

### **MEETING GOALS**

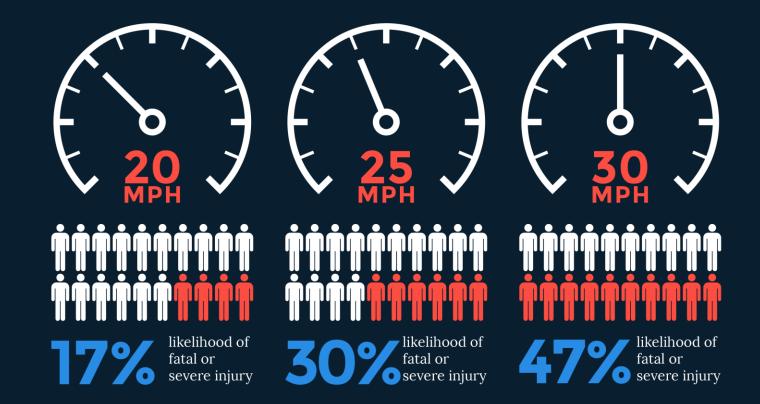
- Introduce more residents to the Neighborhood Slow Streets project
- Share our concept plans for your feedback

### VISION ZERO BOSTON

- Commitment to eliminate all fatal and serious injuries by 2030
- Designing for the most vulnerable benefits everyone
- "Early Action" policy in Go Boston 2030



# **SLOWER SPEEDS, SAFER STREETS**




### **NEIGHBORHOOD SLOW STREETS**

A zone-based approach to traffic-calming requests

- A bounded area of local streets
- Speed limit reduced to 20 MPH
- Self-enforced lower speeds through targeted traffic-calming techniques

## **WHY ZONE-BASED?**

- Avoid the "transfer effect"
- Drivers seek alternate routes
- Traffic and/or speeds may increase on parallel routes without traffic calming



# PROGRAM GOALS

- Reduce vehicle speeds
- Fewer crashes resulting in injury or property damage
- Improved perception of safety
- Quality of life benefits

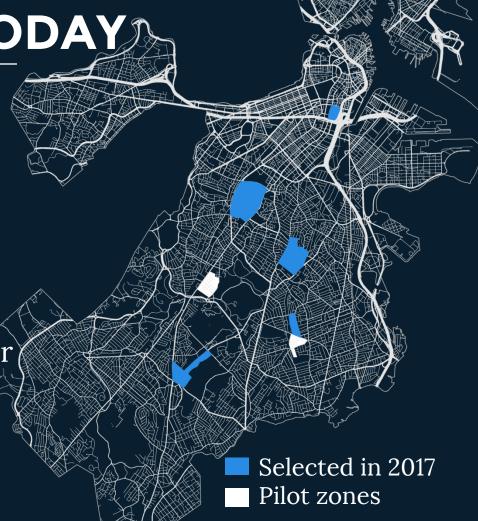
## SEVEN ZONES TODAY

### Pilot zones:

- Talbot-Norfolk Triangle
- Stonybrook

### Selected in 2017:

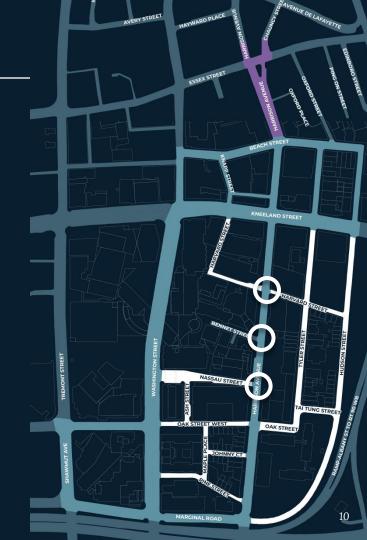
- Chinatown
- Grove Hall-Quincy Corridor
- Highland Park
- Mt Hope/Canterbury
- West of Washington





## CHINATOWN ZONE

- Slow Streets zone includes only the streets in **white** 
  - and potential improvements at Harrison Ave intersections O
- Other nearby projects:
  - Phillips Square (purple streets)
  - Vision Zero Focus (light blue streets)
- Other streets (darker blue streets)



## CHINATOWN ZONE

- Some facts about the area:
  - Nearly 1 in 4 households have a child under 18
  - 8% of residents are aged 65 or older, 15% are aged 60 or older



### **COMMUNITY INPUT AND OBSERVATIONS**

- Group walk on October 3, 2017 helped identify key issues
- Community members submitted comments
- Multiple site visits by project team this spring (March-June) to observe how people use the streets



## **CONCERNS WE HEARD**

- Poor visibility at crosswalks
  - People park right next to crosswalks
- People driving do not yield to people in crosswalks
- Considerations for Emergency vehicles



# **ACTIVE COMMUTES**

- Of working residents, vast majority are walking, taking transit, or bicycling regularly
- Many kids and older adults walking in the neighborhood
- Many people going to and from Tufts Medical Center



### TRAFFIC COUNTS

- 5 mid-block counts
  - Mid-block counts include vehicle speeds
- 7 intersection counts
  - Intersection counts tell us if people turn or continue through
- Data collected in May 2018



## **VEHICLE SPEEDS IN CHINATOWN**

STREET	85 <sup>TH</sup> PERCENTILE SPEED	% OF VEHICLES TRAVELING 25+ MPH
Oak St (Eastbound)	18.1	1%
Pine St (Eastbound)	16.8 mph	0%
Tyler St (Northbound)	17.5 mph	1%
79 Hudson St (Southbound)	19.0 mph	7%
183 Hudson St (Southbound)	24.6 mph	18%

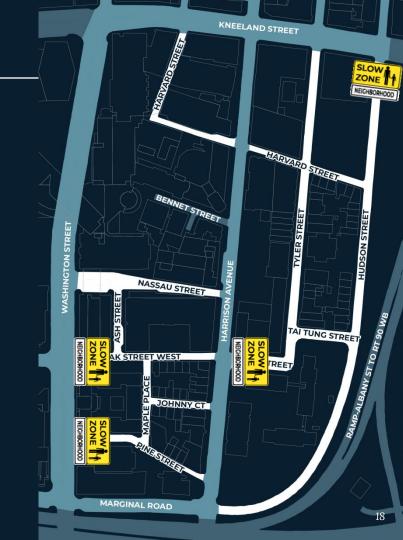


Locations approximate



# **CONCEPT PLAN**

• Gateways at entrances to 20 MPH zone



### **GATEWAY SIGNS & MARKINGS**

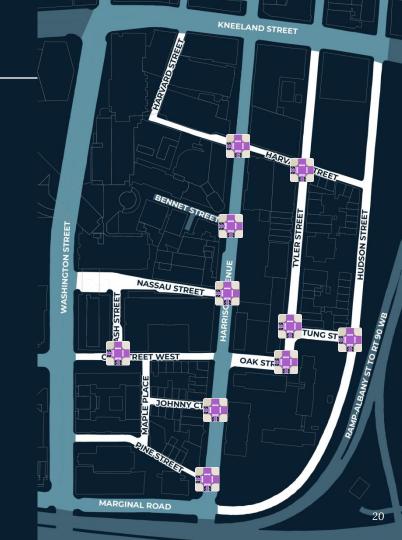
- Located as people enter the zone
- Signed for 20 MPH
- Supplemented with 20 MPH pavement marking



Stonybrook Neighborhood Slow Streets Zone

## **CONCEPT PLAN**

- Gateways
- Daylighting



### **DAYLIGHTING**

- Improves visibility for drivers, pedestrians
- Restricts parking 20' from intersection, per City rules
- Generally only nearside approach to intersection



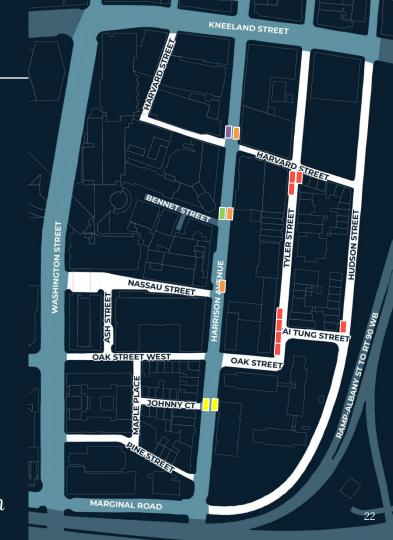
### **CONCEPT PLAN**

- Gateways
- Daylighting

#### **PARKING IMPACTS**

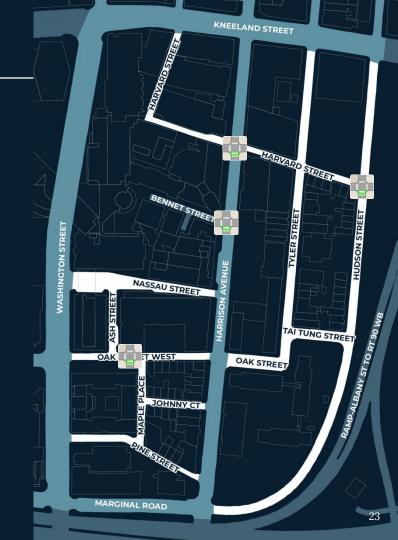
- 1 1-hour parking, 8 am 4 pm
- 8 Resident parking
- 3 Metered / resident 6 pm 8 am, Mon Sat
- 2 Metered
- 1 Tufts patient, 6 am 6 pm, Mon Fri
- 15 Total

\*Existing no-parking regulations at Oak and Ash



# **CONCEPT PLAN**

- Gateways
- Daylighting
- Enhanced crosswalks



### **ENHANCED CROSSWALK OPTIONS**

- Designs will consider specific context of each location
- Looking into feasibility of different designs
  - Need to understand drainage and accessibility issues
  - Designs need to be approved by Engineering staff



## **EXPLORING: RAISED CROSSWALKS**

 Crosswalk is level or near-level with sidewalk Slows drivers Improves visibility - Easier for people with wheelchairs, walkers, strollers, carts

# **EXPLORING: RAISED CROSSWALKS**



Rendering of a raised crosswalk at the example intersection, Harrison Ave and Bennet St.

### **ALTERNATIVE: CURB EXTENSIONS AND SIGNS**

 Curb extensions Reduces crossing distance Improves visibility by restricting parking at intersection Pedestrian crossing signs with lights Alerts drivers that people are trying to cross the street May be possible in some locations, cannot be installed at every crosswalk

### **ALTERNATIVE: CURB EXTENSIONS AND SIGNS**



### **CONCEPT PLAN**

- Gateways
- Daylighting
- Enhanced crosswalks
- Chicane on Hudson St



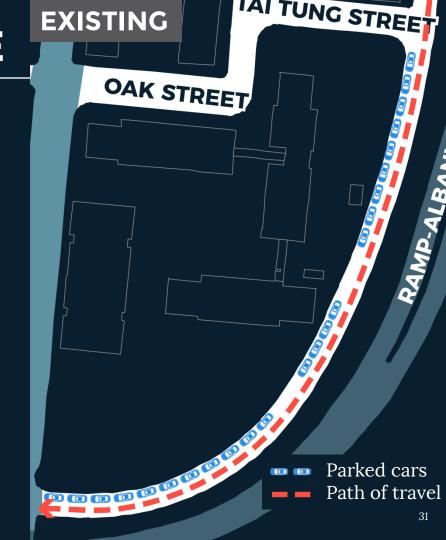
## **HUDSON ST: VEHICLE SPEEDS**

STREET	85 <sup>TH</sup> PERCENTILE SPEED	% OF VEHICLES TRAVELING 25+ MPH
Oak St (Eastbound)	18.1	1%
Pine St (Eastbound)	16.8 mph	0%
Tyler St (Northbound)	17.5 mph	1%
79 Hudson St (Southbound)	19.0 mph	7%
183 Hudson St (Southbound)	24.6 mph	18%

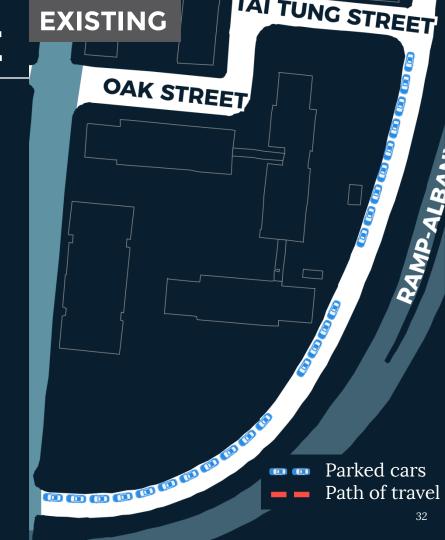


Locations approximate


- Creates a gradual "S" curve on the street
- Slows drivers
- Parking will flip sides



- Creates a gradual "S" curve on the street
- Slows drivers
- Parking will flip sides



- Creates a gradual "S" curve on the street
- Slows drivers
- Parking will flip sides



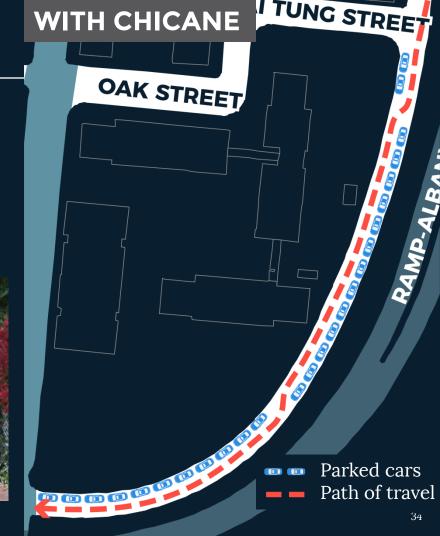
Sparks St, Cambridge, MA Image source: Google maps



- Creates a gradual "S" curve on the street
- Slows drivers
- Parking will flip sides

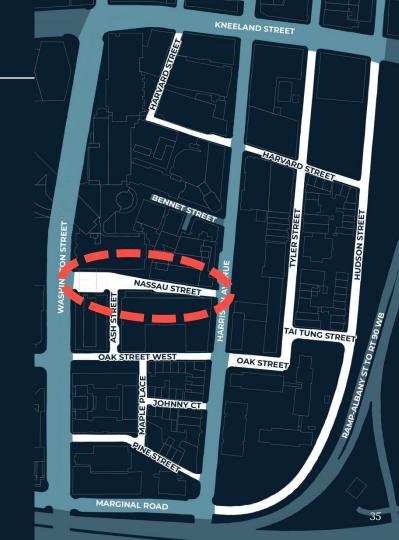


Sparks St, Cambridge, MA Image source: Google maps



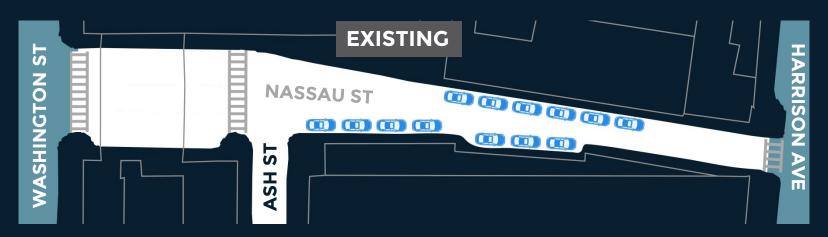
## **CONCEPT PLAN**

- Gateways
- Daylighting
- Enhanced crosswalks
- Chicane on Hudson St
- Nassau St



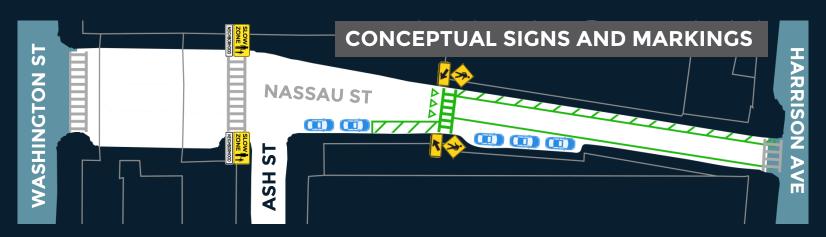
### **NASSAU ST**

- Exploring pavement markings and signs
  - Better organizes the street
  - Alerts drivers to the presence of people walking



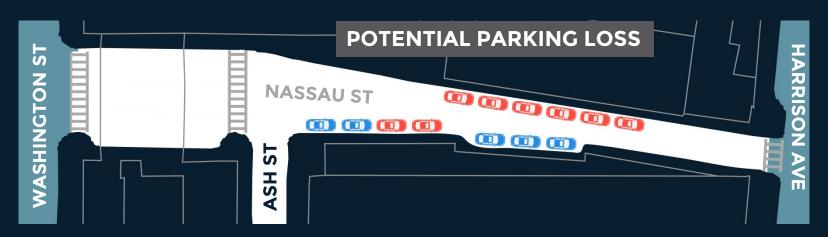
### **NASSAU ST**

- Exploring pavement markings and signs
  - Betters organize the street
  - Alerts drivers to the presence of people walking



### **NASSAU ST**

- Exploring pavement markings and signs
  - Better organizes the street
  - Alerts drivers to the presence of people walking



### **OUR NEXT STEPS**

**JULY 2018** 

Public meeting #1 (Tonight)

Refine concepts, as needed, based on your and your

neighbors' feedback

**FALL - WINTER 2018-19** 

Develop engineered design plans
Internal review with BTD and PWD

**LATE WINTER 2019** 

Public meeting #2 to share final plans

Finish design

Internal review with BTD and PWD

**LATE SPRING 2019** 

Schedule construction with PWD, share anticipated schedule with public

