

# **MEETING GOALS**

- Review original goals for diverter
- Share data collected and community feedback
- Discuss potential next steps

# **NEIGHBORHOOD SLOW STREETS**

- Developed to manage requests for traffic-calming, supplemental to ongoing PWD and BTD full redesign and reconstruction
- Emphasis on quick-build, lower-cost changes to slow traffic and improve safety

# STONYBROOK NSS TIMELINE

NOVEMBER 2015	Initial community walk and presentation
---------------	---

JANUARY 2016 Initial data collection for NSS project

**FEBRURARY 2016** Neighborhood meeting and presentation

**AUGUST 2016** Additional observations and data collected

**SEPTEMBER 2016** Shared idea at public meeting

SPRING 2017 Additional in-field meetings

Plan refinement

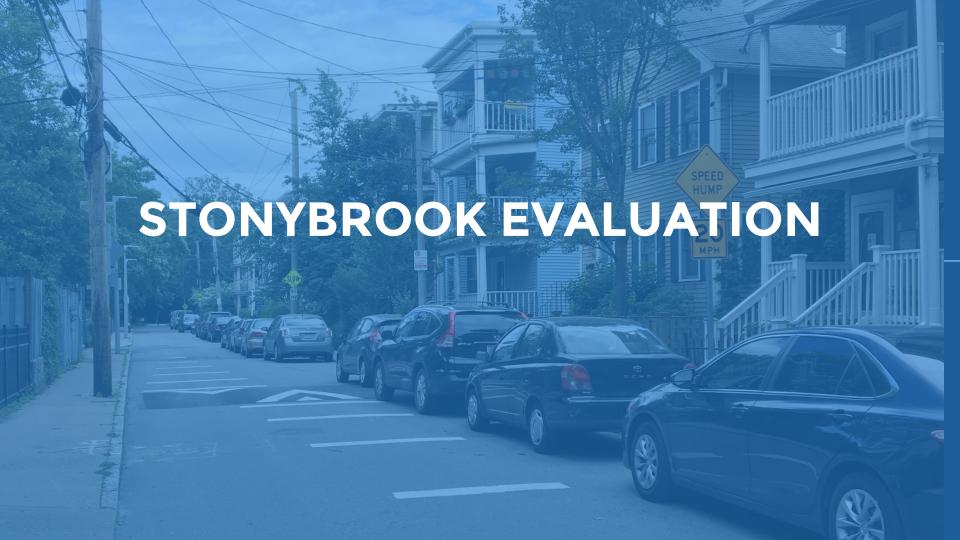
FALL 2017 Speed humps and daylighting added

**JUNE 2018** Diverter installed

**JULY 2018** NSS project data collection

OCTOBER 2018 Diverter removed

**NOVEMBER 2018** Diverter-specific data collected

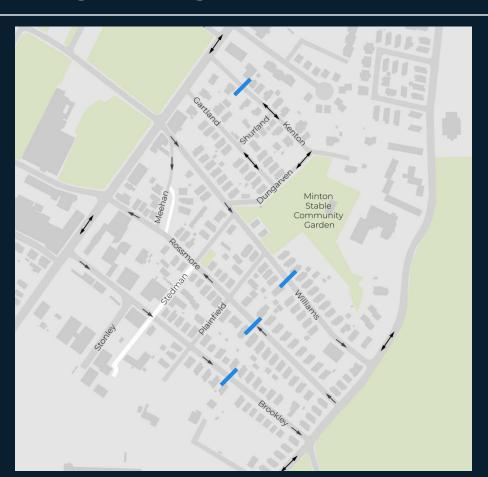


# STONYBROOK EVALUATION

Primary measurement: reduction in speeds

Traffic data collected on:

- Brookley
- Rossmore
- Williams
- Kenton

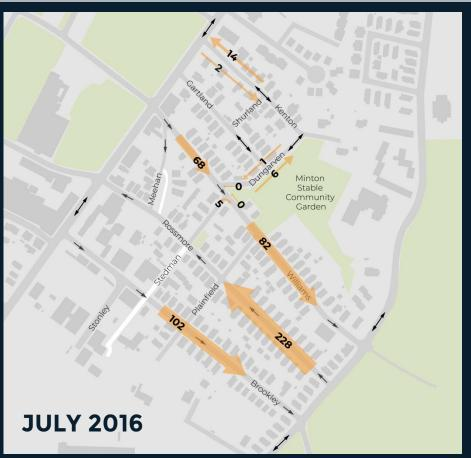


# **VOLUMES: ALL DAY**



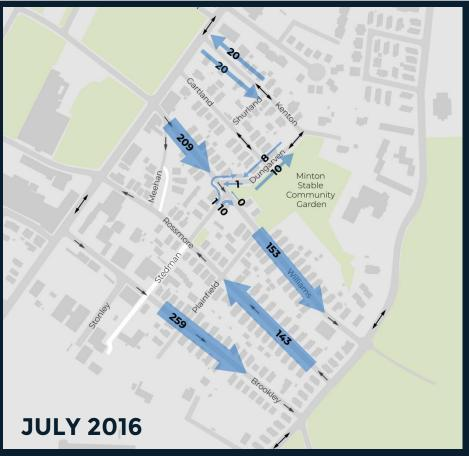
# **STONYBROOK: AM**



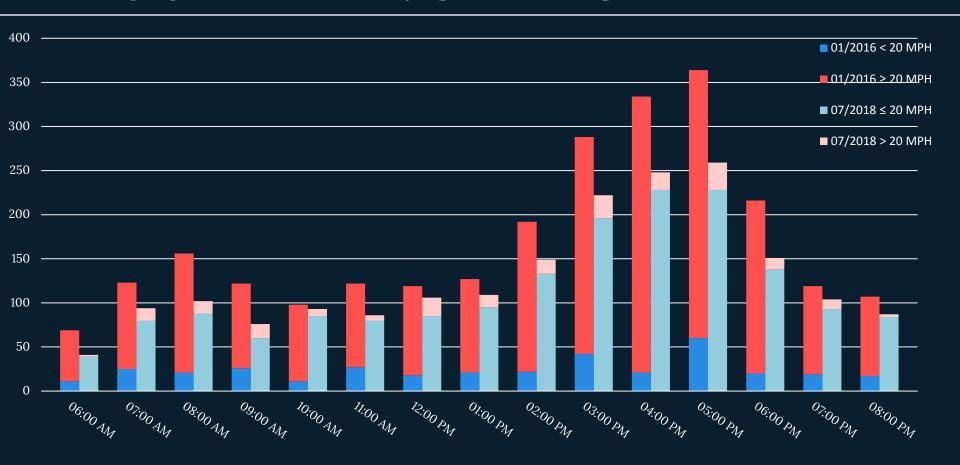


# **STONYBROOK: PM**

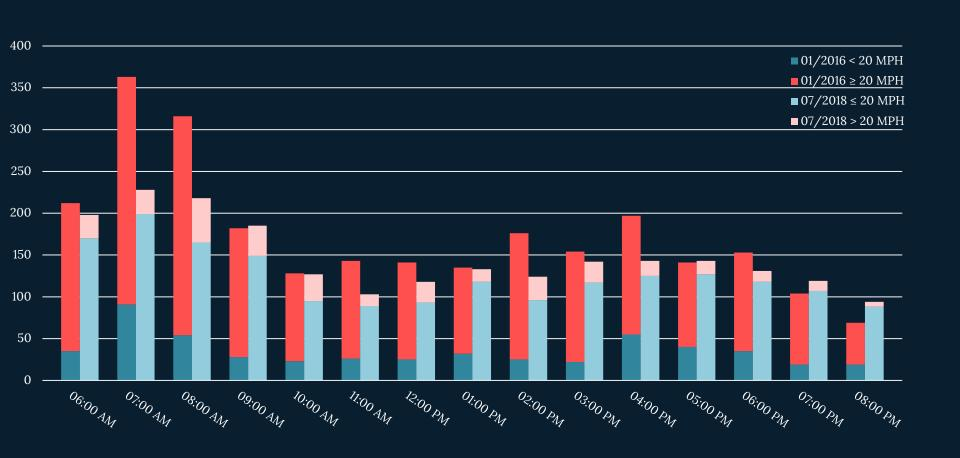




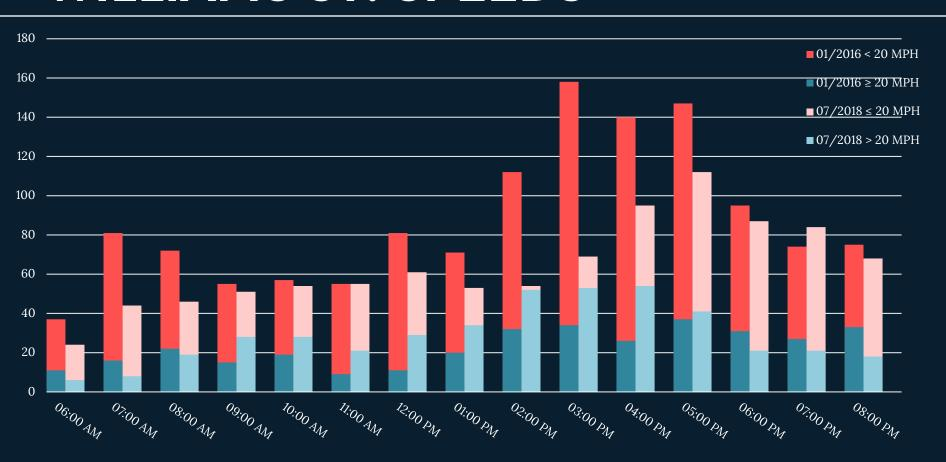
# **BROOKLEY RD: SPEEDS**



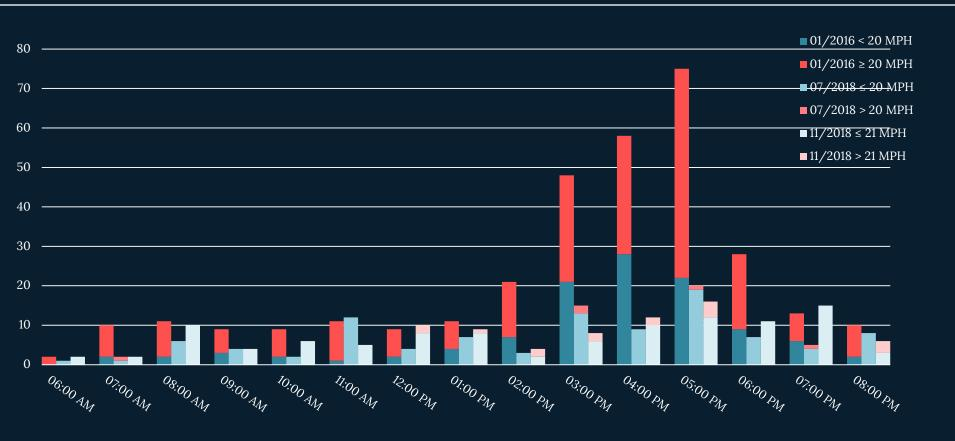
# **ROSSMORE RD: SPEEDS**



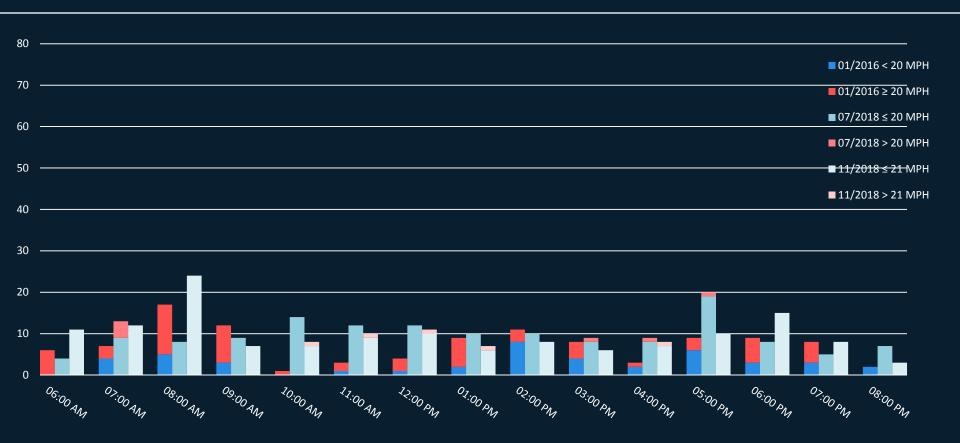
# **WILLIAMS ST: SPEEDS**



#### **KENTON RD: EASTBOUND SPEEDS**



# **KENTON RD: WESTBOUND SPEEDS**





### **DIVERTER GOALS**

We proposed the diverter to address community-noted issues:

- Wrong-way driving on Washington Street
- Drivers cutting through Hatoff's driveways
- Wrong-way driving on Williams Street
- Visibility issues at intersection of Dungarven/Kenton
- Volume of vehicular traffic on Kenton Road

#### **DIVERTER CONCERNS**

Before piloting the diverter, we heard concerns from the community:

- Unnecessary diversion of traffic to already-busy
   Washington St or to Williams St
- Diverter would "privatize" some streets, create a gated community
- Inconvenient re-routing for people who live in the neighborhood
- Aesthetically unpleasant
- Impacts to snow plowing, trash pick-up, and emergency access

#### **WE HAD A ROCKY START**

- New-to-us materials had a longer lead time for procurement
- Crews were challenging to schedule
- Flyered homes in immediate neighborhood
  but just one day before installation
- First week confusion, frustration, and additional traffic on Gartland
- Slow uptake in Waze, Google, etc.

# **DIVERTER RESULTS**

- Significant reduction in total vehicles on Kenton **and** in speeding vehicles
- No diversion to other streets in zone (e.g., to Williams)
- Mostly positive feedback following acclimation

# **POTENTIAL OPTIONS**

Add speed hump on Dungarven

Make
Dungarven
one-way
from Kenton
to Williams

Leave Dungarven as-is

Make
Dungarven
one-way to
Kenton from
Williams

Make Dungarven one-way south from Kenton to Gartland, two-way between Gartland and Williams

Make Dungarven one-way north from Gartland to Kenton, one-way from Williams Apply for temporary art permit, paint mural

Other ideas??

Re-install diverter in different location

> Re-install diverter in same location

### **NEXT STEPS**

- Brainstorm potential ideas
- For each idea: Who will benefit? Who will be adversely impacted by it?
  - Geography, mode of travel, age, etc.
  - Safety, health, access, climate, etc.
- Is there additional information you need to inform your preferred solution?

