



Boston Transportation Department Gregory Rooney, Acting Commissioner June 20, 2019 | Public Meeting 45 Stanton St

MEETING GOALS

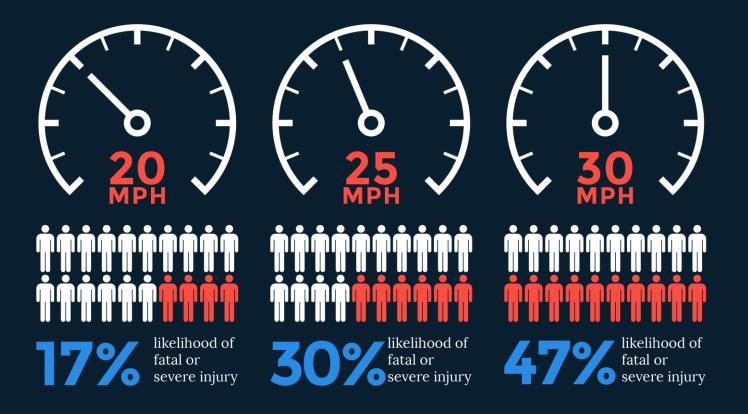
- Introduce more residents to the Neighborhood Slow Streets project
- Review data collected
- Share our proposed approach for your feedback

VISION ZERO BOSTON

- Commitment to eliminate all fatal and serious injuries by 2030
- Designing for the most vulnerable benefits everyone
- "Early Action" policy in Go Boston 2030



SLOWER SPEEDS, SAFER STREETS



Source: Impact Speed and a Pedestrian's Risk of Severe Injury or Death, Brian Tefft, AAA Foundation for Traffic Safety, 2011

NEIGHBORHOOD SLOW STREETS

Program goals:

- Reduce vehicle speeds
- Fewer crashes resulting in injury or property damage
- Improved perception of safety
- Quality of life benefits

NEIGHBORHOOD SLOW STREETS

A zone-based approach to traffic-calming requests

- A bounded area of local streets
- Speed limit reduced to 20 MPH
- Self-enforced lower speeds through targeted traffic-calming techniques

NEIGHBORHOOD SLOW STREETS

Prioritizes areas in the most need for trafficcalming, based on established criteria:

- High population of youth, older adults, and/or people with disabilities
- High rate of crashes per mile on neighborhood streets that result in an EMS response
- Include, or border, community places such as public libraries, schools, and parks
- Support existing and planned opportunities for walking, bicycling, and access to transit

TWELVE ZONES TODAY

Pilot zones:

- Talbot-Norfolk Triangle
- Stonybrook

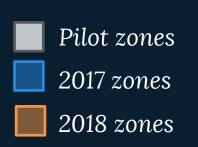
Selected in 2017:

- Chinatown
- Grove Hall-Quincy Corridor
- Highland Park
- Mt Hope/Canterbury
- West of Washington

Selected in 2018:

- DUN East
- DUN West
- Redefining Our Community
- Washington-Harvard-Norwell
- West Selden & Vicinity

TWELVE ZONES TODAY





ROC TIMELINE TO DATE

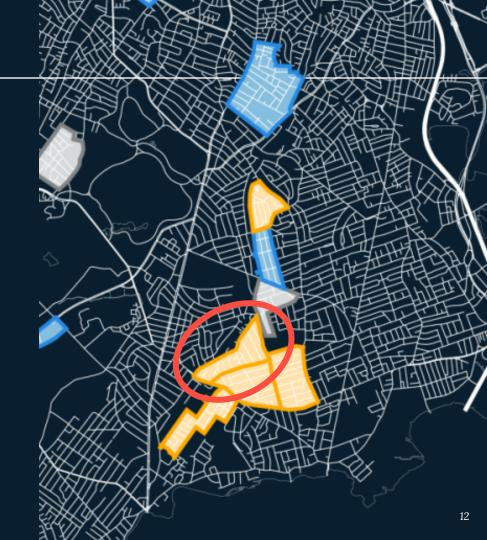
JUNE 22, 2018	Application period opens
OCTOBER 2, 2018	ROC selected
OCTOBER 8, 2018	ROC community walk
OCTOBER 20, 2018	DUN community walk
NOVEMBER 2018	Data collection
DECEMBER 2018 – APRIL 2019	Concept design development
JUNE 20, 2019	Public meeting #1

REDEFINING OUR COMMUNITY SLOW STREETS

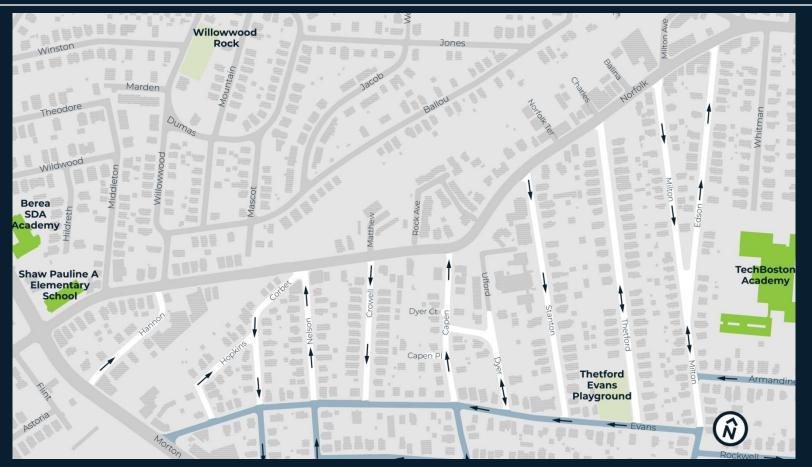
ROC ZONE

Some facts about the area:

- 43% of households have a child under 18
- 7% of residents are aged 65 or older
- Just over 40% of working residents walk, bike, and take public transit to work



ROC ZONE

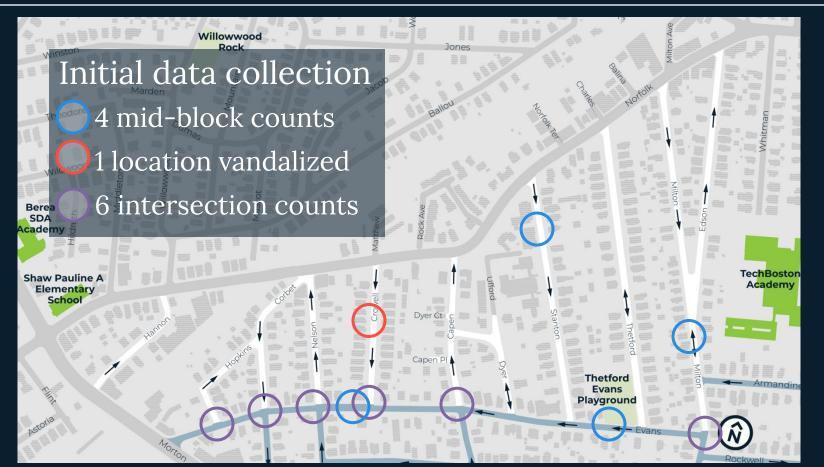


CONCERNS WE HEARD

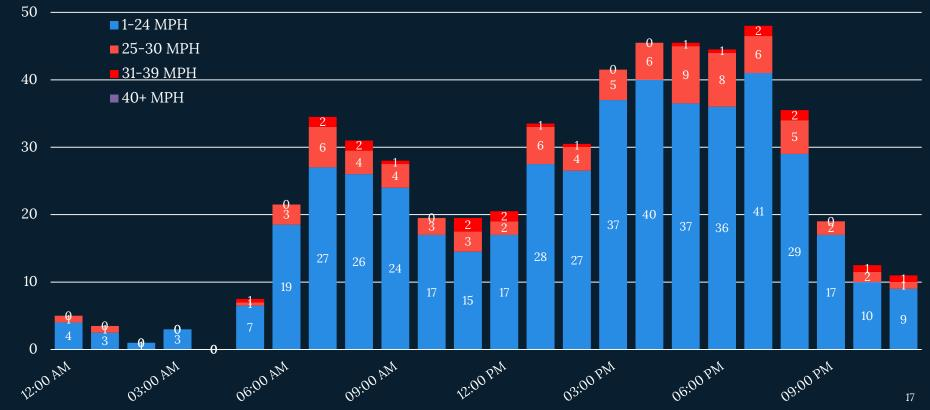
- Vehicle speeds!
- Multiple issues with Milton & Edson speeding, confusing intersection, u– turns
- Interest in converting Evans St from two-way to one-way

REDEFINING OUR COMMUNITY DATA

NEIGHBORHOOD TRAFFIC COUNTS

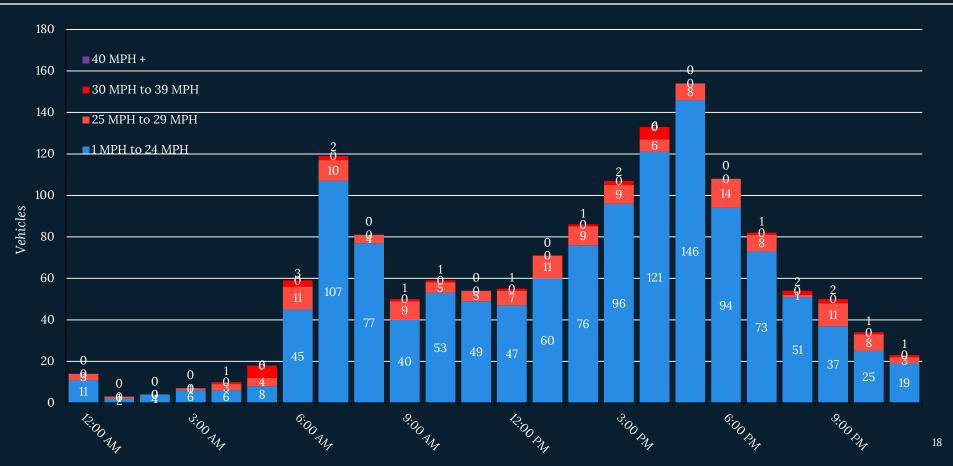


STANTON ST

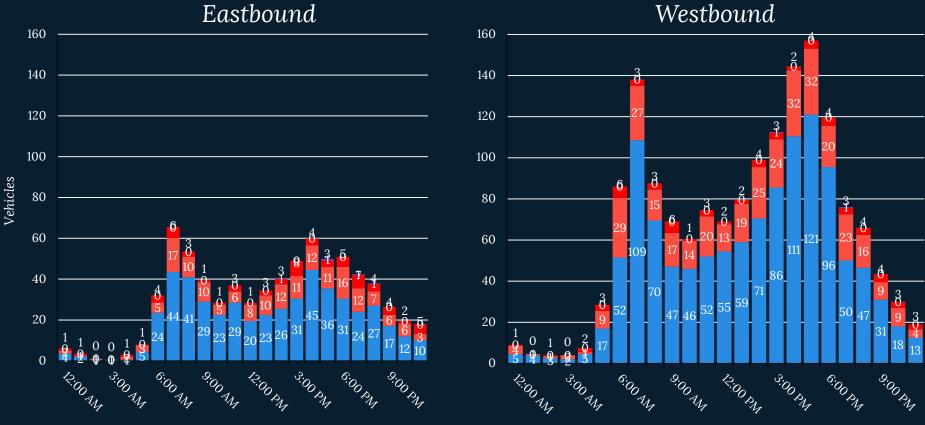


Vehicles

EVANS ST (WEST OF THETFORD)



EVANS ST (WEST OF CROWELL)



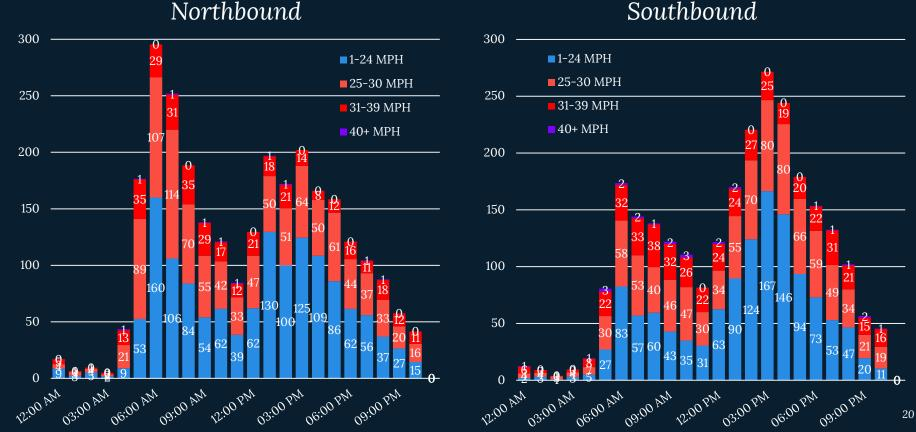
■ 40 MPH + ■ 30 MPH to 39 MPH ■ 25 MPH to 29 MPH ■ 1 MPH to 24 MPH

■ 40 MPH + ■ 30 MPH to 39 MPH ■ 25 MP<u>H to 29 MPH</u>

■1 MPH to 24 MPH

MILTON AVE

Vehicles



REDEFINING OUR COMMUNITY CONCEPT DESIGNS

ZONE-WIDE: SPEED CONTROL

- Streets inside zone will be signed for 20 MPH
- Supplemental pavement markings



SPEED HUMPS IN BOSTON

- Located on property lines (where feasible)
- Not located at driveways or intersections
- Spaced approx. 150' 250'
- No impact on parking
- No impact on drainage
- Cannot be used on hills or too close to a curve



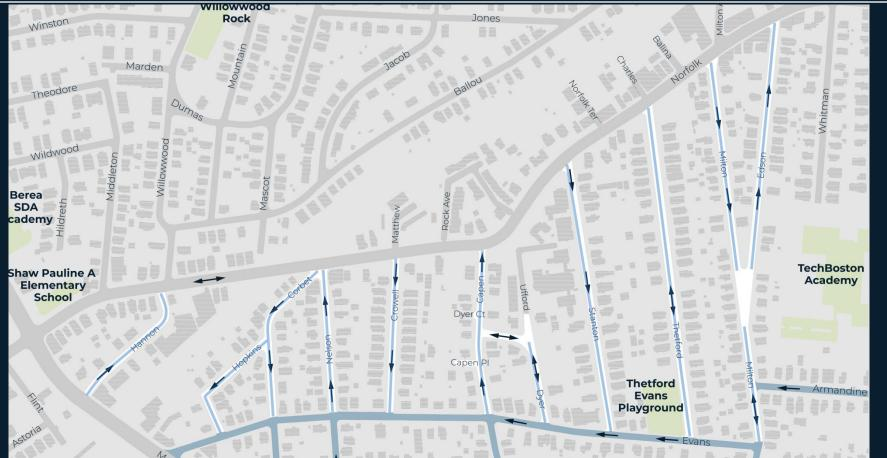
SPEED HUMPS ARE NOT SPEED BUMPS!

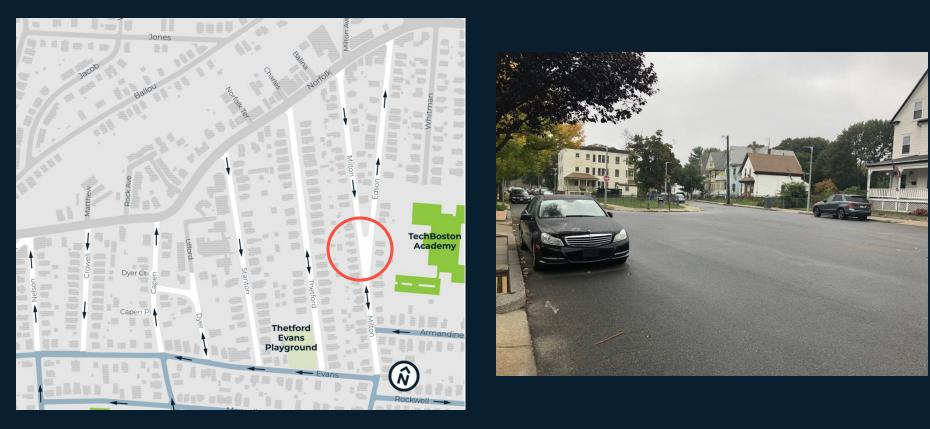


YES! Gradual taper up and down, 12 to 14 feet long

NO! Abrupt, hard bump, 3 to 4 feet long

POTENTIAL STREETS FOR SPEED HUMPS





Safety concerns:

- Observed high speeds
- Lots of open pavement
- Some reported confusion about where the two-way portion ends



Re-design challenges:

- Accommodating Uturns
- Retaining access for the many driveways

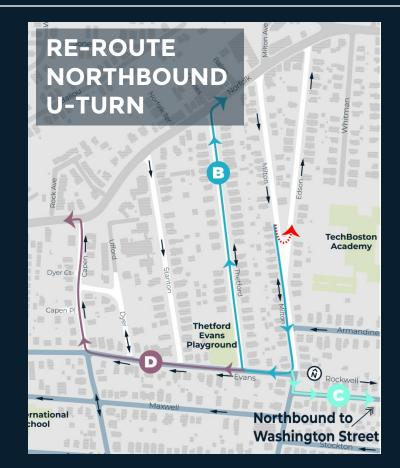


Over the course of an average day:

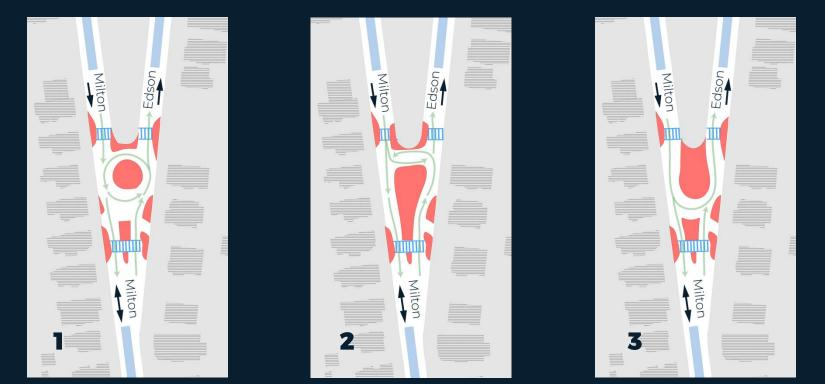
- 1827 southbound continue through on Milton
- **167 southbound** make a U-turn up Edson
- 1943 northbound continue through on Edson
- 27 northbound make a Uturn south on Milton



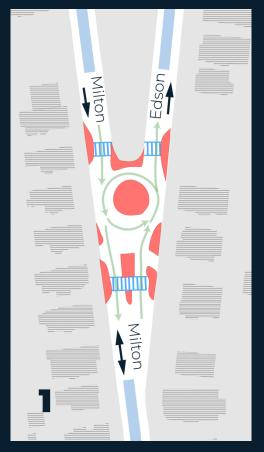




Potential ways to calm speeds, organize intersection, and add crosswalks while maintaining some U-turns and all driveway access:

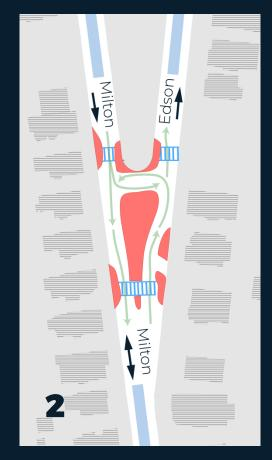


31



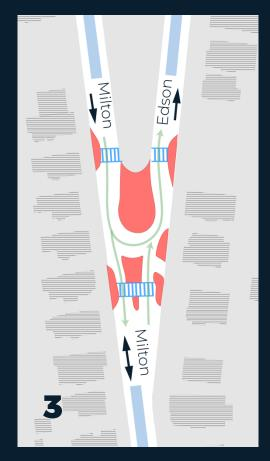
Concept 1:

- Mini traffic circle with curb extensions
- Reduces conflict points, slower vehicle speeds, safe crosswalks
- Permits U-turns northbound and southbound



Concept 2:

- Larger median island with curb extensions
- Slower vehicle speeds, safe crosswalks
- Permits U-turns northbound and southbound
 - Some conflicts between U-turning drivers
 - May have some vehicle queues up Milton because turn must be taken slowly



Concept 3:

- Large curb extension with multiple smaller ones
- Fewest conflict points, slower vehicle speeds, safe crosswalks
- Permits U-turns northbound only

MILTON AVE (SOUTH OF EVANS)

- Challenging to cross street safely
- People park on sidewalks to avoid side-swipes
- Narrow for two-way travel



MILTON AVE (SOUTH OF EVANS


Proposal:

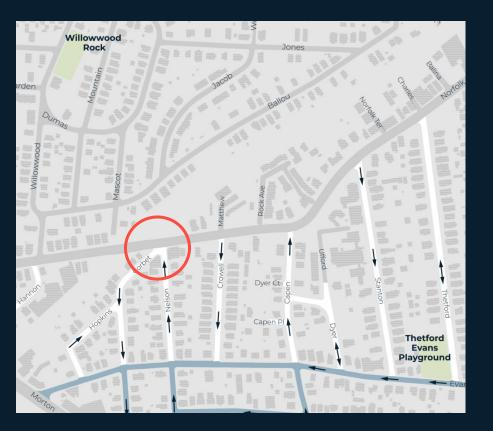
- Create new
 raised crosswalk
- Restrict parking to improve crosswalk visibility and to better facilitate two-way travel

Evans Street	Evans Street
→ Rockwell Street	→ Rockwell Street
	Maxwell Street
Maxwell Street +	Maxwell Street - 6
Stockton Street	- Stockton Street
	OPTION 2
→ Selden Mora Street →	→ Selden Mora Street → 36

RAISED CROSSWALK

- Crosswalk is level or near-level with sidewalk
- Slows drivers at intersection
- Improves visibility of people crossing the street
- Easier for people with wheelchairs, walkers, strollers, carts







- Wide intersection
- Visibility limited by MBTA bridge
- High-speed turns left from Norfolk to Corbet



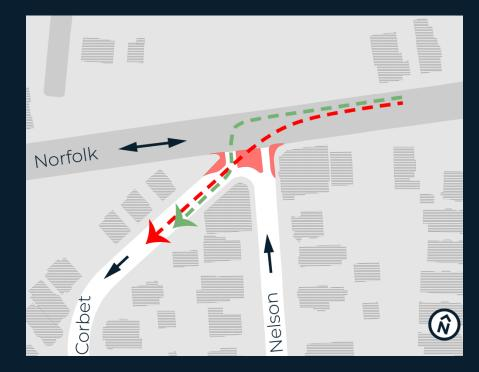
Possible changes:

- Extend sidewalks on Corbet and on Nelson
- Build island between Corbet and Nelson
 - Raised crosswalk
 slows for turn from
 Nelson to Corbet



Possible changes:

- Extend sidewalks on Corbet and on Nelson
- Build island between Corbet and Nelson
 - Slows turn from Norfolk to Corbet



CORBET ST AT HOPKINS ST





CORBET ST AT HOPKINS ST

Safety concerns:

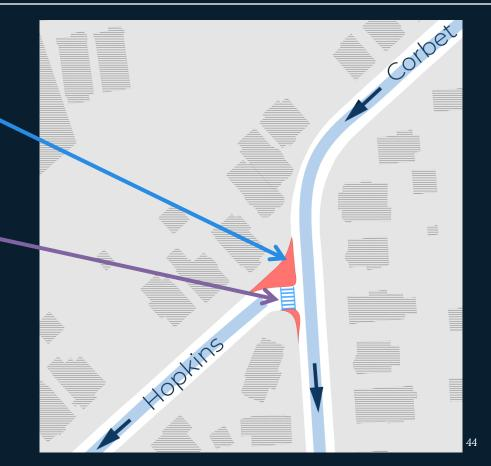
- Poor visibility
- Want a crosswalk
- Slow drivers as they approach Corbet



CORBET ST AT HOPKINS ST

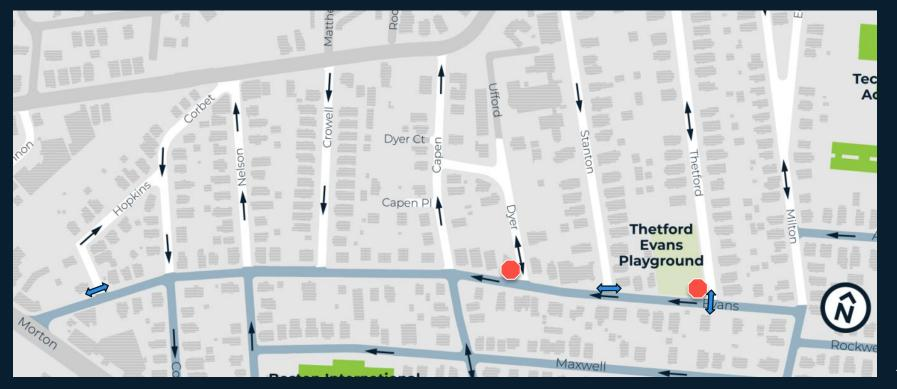
Possible changes:

- Extend sidewalks on Corbet and Hopkins
- Add crosswalk



Proposed new Stop sign


Proposed new crosswalk



- Narrow for two-way travel, when cars are parked on both sides
- Request to study extending "one-way" to Morton



- Heavier travel westbound
 - Average westbound volume: 1588 vehicles
 - Average eastbound volume: 736 vehicles
- Noted speeding
 - **32%** travel at 25 MPH or more eastbound
 - 27% westbound



Vehicular traffic to re-route



Possible alternative routes



OUR NEXT STEPS

JUNE 2019

- Public meeting # 1 (tonight!)
- Adjust course, as needed, based on your and your neighbors' feedback
- SUMMER-FALL 2019
- FALL 2019 WINTER 2020
- **SPRING 2020**

- Internal review with BTD and PWD
- Public meeting # 2
- Finish design •

•

Internal review with BTD and PWD •

• Develop engineered design plans

- Review from BWSC, Disabilities, BPDA, ONS, etc. •
- Approval from Public Improvements Commission •
- Schedule construction with PWD
- Pre-construction notification

WE WANT YOUR FEEDBACK

We've presented some ideas, but nothing is decided at this time. Your ideas and questions are needed!

Tonight:

- Ask us questions
- Add additional concerns, questions, and comments to maps

Through July:

- Review meeting materials online
- Provide comments online or via phone, email, and letter

THANK YOU

boston.gov/slow-streets/roc visionzero@boston.gov