

BIKE SHARE TODAY

- 270+ stations
- 2500+ bikes
- Owned by
 - Boston,
 - Brookline,
 - Cambridge, and
 - Somerville
 - And soon Everett!
- 8+ million trips





GO BOSTON 2030

- **2030 ASPIRATION**: Every home in Boston will be within a 10-minute walk of a:
 - rail station or key bus route
 - car share
 - Bluebikes station
- Early action commitment to increase the number of bike share stations in Boston

· Access 1 - a Access 2 **Bikeshare Network** a Salety 1 O Safety 2 Affordability Expansion O Sustainability/Rasiliancy 1 O Sustainability/Resiliency 2 · Gournance Increase the number of bikes and stations dantified on the ballet on an to reach more Bostonians **Project Description** broader access in all densely-popula Benefits and Issues Addressed Implementation Public Input Bilorsharing provides area residents, visitors, and Approximate Cost: \$6.5 million for installation workers with additional transportation options and Funding Sources: Title and other sponsorships, increases connectivity within the existing public advertising, private foundation and public agency connectors to from based stations. As an respectation network, serving as a key first male greets, developer funding, user-generated revenues. ant-mile consection to rapid transit, commuter rail and CDB capital and operating funds range Line stations have Halveur decking mations, and bue stops. Biteshare below reduce the Who's Responsible: ETD stations, but there are fact to no stations in th Time Frame: Cagning number of single-occupant vehicle trips for work and non-work purposes in the region, supporting reighborhoods surrounding them. Adding you tations in those prope would allow people who Boston's mode shift goals. Additionally, the ine farther from transit the apportunity to take In 2016, 23 new Inheshare stations were installed widespread availability of low-cost, public bicycles means residents can choose an active, healthy in Rosbury, northern Dorchaster, East Boston, Brighton, and the Seaport. Continued expansion is illestyle and reduce greenhouse gas emissions. In the future, bikeshare stations will be integrated into Neighborhood Mobility microl-labs (pl.4s) that hoter his mura, carchare, bliestham, electric vehicle harging, and improved wayfinding across the city.

ACTION PLAN Preparation of Boston region Projects and Police

VISION People's Voice I Boston Today Goals and Targets

2018-19 EXPANSION

- 120+ new stations in Boston
- Largest investment in system, ever
- More reliable, easier to use, available in more neighborhoods





BEING DENSE IS A GOOD THING

- Keep stations near each other
- More nearby stations means more places to find a dock or a bike
- Bike share becomes a more reliable option





EXPANDING THE SYSTEM


- In areas with the most demand for bike share, stations should be no more than a 3- to 5-minute walk
- In neighborhoods that are further from the system's core, stations should be no more than a 10-minute walk





TYPICAL BIKE SHARE STATION

- 51' long, 6' wide
- A solar panel
- A kiosk for rentaltransactions
- 19 bike docks-
- A map panel-





OFF-STREET: SIDEWALKS, PLAZAS





Leave room for people walking, with strollers, in wheelchairs Sidewalk must be at least 11' wide



IN-STREET: PARKING LANES





Provide parking for 19 bikes in the same space as about 3 cars

Stored December – April for snow plowing



PRIVATE PROPERTY





Land-owners must agree and sign legal documents Publicly available at all times, easy for crews to service



OTHER AGENCIES AND DEPARTMENTS






MBTA, DCR, etc.


Agencies/departments must agree and sign legal documents



GOOD LOCATIONS ARE

Visible Sunny Clear of utilities Open for business







GREAT LOCATIONS ARE

Visible

Sunny

Clear of utilities

Open for business

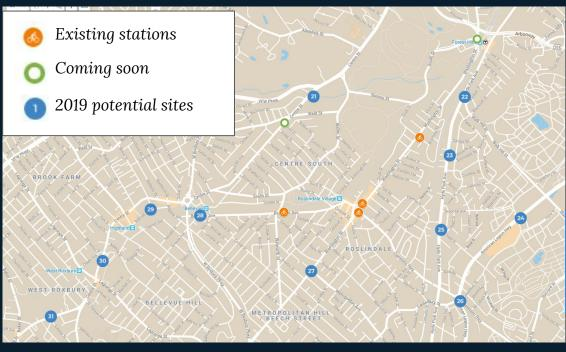
WHERE YOU WANT TO GO!





POTENTIAL NEW SITES

7-9 new stations



POTENTIAL SITES

- 21 Arboretum at Weld Research Bldg
- 22 Hyde Park Ave at Walk Hill St
- 23 Hyde Park Ave at Northbourne Rd
- 24 American Legion Highway at Canterbury St
- 25 Mt. Hope St at Hyde Park Ave
- 26 Cummins Highway at American Legion Highway
- 27 Washington St at Metropolitan Ave
- 28 Belgrade Ave at Anawan Ave
- 29 Centre st at Post Office
- 30 Centre St at Parkway YMCA
- 31 Spring St at Powell St

28. BELGRADE AVE AT ANAWAN AVE







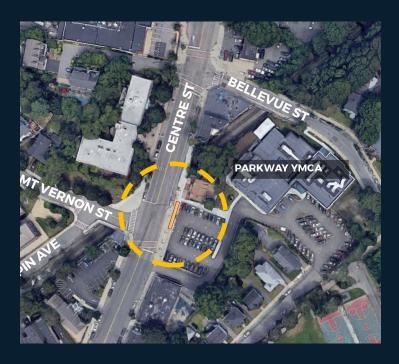
29. CENTRE ST AT POST OFFICE







30. CENTRE ST AT PARKWAY YMCA








31. SPRING ST AT POWELL ST







NEXT STEPS

- Feedback today
- Surveys
- Public meeting
 - June 13

 - 6:30-8pmBCYF Roche
- Installation this summer

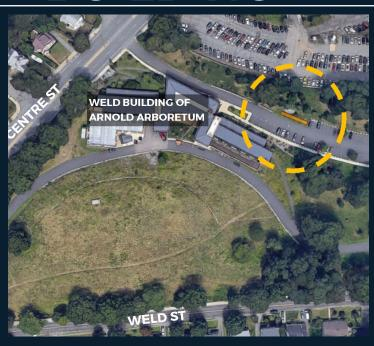




IDEAS? QUESTIONS? COMMENTS?



21. ARBORETUM AT WELD RESEARCH BUILDING







22. HYDE PARK AVE AT WALK HILL ST







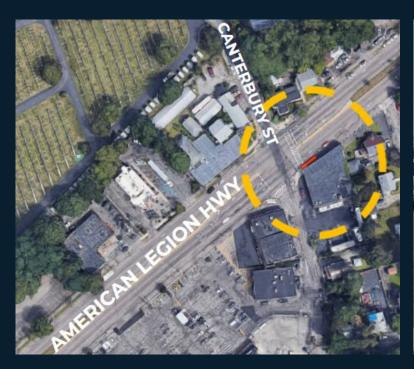
23. HYDE PARK AVE AT NORTHBORNE RD







24. AMERICAN LEGION HWY AT CANTERBURY ST









25. MT HOPE ST AT HYDE PARK AVE







26. CUMMINS HWY AT AMERICAN LEGION HWY







27. WASHINGTON ST AT METROPOLITAN AVE

