Welcome to the Meeting! We will begin at 6:05.

BLUE HILL AVE

Transportation Action Plan and Vision Update

September 30, 2020



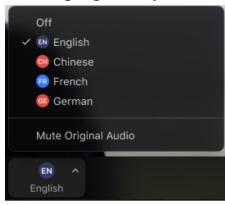
BLUE HILL AVE Transportation Action Plan and Vision Update September 30, 2020 Mayor Martin J. Walsh Slide 2

For those on a computer:

1. In your meeting/webinar controls, click **Interpretation**.



2. Click the language that you would like to hear.



3. (Optional) To hear the interpreted language only, click **Mute Original Audio**.

For those on a mobile device:

1. In your meeting controls, tap the ellipses icon (...).



- 2. Tap Language Interpretation.
- 3. Tap the language you would like to hear.



4. (Optional) Tap the toggle to **Mute Original Audio.**



5. Click **Done**.

ZOOM ETIQUETTE

- We will be recording this meeting and posting it on the BTD website so anyone who is not present can listen in later.
- Everyone except for the speaker will be on mute during the meeting.
 - o If you want to speak, please leave a message in the Chat or use the **"hand raise"** function. We will then unmute you and give you the chance to speak.
- If you have a question but don't want to speak, feel free to leave the question in the Chat and we will read it aloud.
- We will unmute everyone for the last half hour or so, to allow people who are in the meeting only on their phones to ask questions.
- If you have any questions after the meeting, please email Matt Moran at <u>matthew.moran@boston.gov</u>
 - We will also leave his email in the chat so you can copy it directly.
- For any technical questions, you can message Alex Renaud, Grace Pattarini, or Matt Moran directly and they can work with you to solve the issue.



MEETING CONTEXT

Purpose of Meeting

- Update the Community
- Continue to Hear Your
 Comments and Issues

Our Mission

- Safety, Public Space, and Mobility
- Short-Term State of Good Repair
 - → Safety Improvements
- Long-Term Vision and Action Plan

Corridor Importance

- Equity
- Public and Active Transportation
 - → High Ridership
 - → High Delay
- Environment
- Community

OFFICE HOURS – COME CHAT WITH US!

Here are other opportunities to engage with the Transit Team on Blue Hill Ave



In-P	er	S	on
------	----	---	----

Virtual

Date: Thursday, October 1

Time:

Place:

12:00 PM - 2:00 PM

Grove Hall Library Branch

Time: Tuesday, October 6
12:00 PM - 2:00 PM

Place: Zoom

Date: Wednesday, October 7

Time: 4:00 PM - 6:00 PM

Place: Mattapan Municipal Lot #14 Corner of Cummings Highway

and Fairway St

Time: Tuesday, October 6

5:00 PM - 7:00 PM

Zoom

Registration information for these events can be found on the project page: boston.gov/blue-hill-avenue Slide 7

MEETING AGENDA

There will be **three** ways for interactive participation throughout the meeting today



- Project Mission
- What We Have Heard
- Early Action Items
- Long-Term Vision
- Next Steps
- Questions & Discussion



AGENCY COLLABORATION





The Boston Transportation Department maintains physical features to manage movement along streets:

- Traffic Signals
- Street Widths
- **Curb Regulations**
- Lane Assignments

The MBTA operates and maintains bus facilities along the corridor, including:

- Routes
- Schedules
- Fares
- Fleet Size and Distribution
- **Bus Operator Training**

CITY DEPARTMENTS IN COLLABORATION

Though the **Boston Transportation Department** is leading this plan...

... we are working closely with many other City departments.



Transportation



Neighborhood Services



Boston Bikes



Age Strong



Disabilities Commission



Public Works



Planning and Development Agency

RELATED CITY of BOSTON PROJECTS



Planning and Development Agency



Public Works



Parks and Recreation



Transportation

- PLAN Mattapan
 - Community-lead plan for Mattapan's future growth
- DND Blue Hill Ave Action Plan
 Spark economic development, business growth opportunities, and

foster the entrepreneurial spirit in the community

- Franklin Park Masterplan

 Crafting a vision for the upcoming \$28 million investment
- Cummins Highway

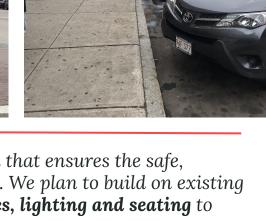
 Reconstruction to improve safety and access for all transportation
 modes
- Warren Street
 Working to reach transit priority goals to combat delays and create safer access
- American Legion Highway
 Creating slower, safer streets and working towards transit priority

MATTAPAN SQUARE - COMPLETE STREETS PROJECT

EXISTING CONDITIONS







Mattapan Square deserves a redesign that ensures the safe, comfortable movement of pedestrians. We plan to build on existing public realm assets such as **street trees**, **lighting and seating** to create an **enhanced pedestrian experience**.





PLAN: MATTAPAN





Sign up for the newsletter and stay up to date at:

Website: bit.ly/PlanMattapan

Slide 14

This City planning initiative seeks to ensure that we preserve wisely, enhance equitably, and grow inclusively. The team is working with the community to create a comprehensive vision for the Mattapan planning area and guide future growth and investment.

FAIRMOUNT LINE

SERVICE ENHANCEMENTS

CHARLIE CARD INITIATIVE

FUTURE VISION

Eight added weekly trips

20% total increase

Earlier and later service

Access Fairmount line using your Charlie Card!

Free transfers within 2 hours

Considerations

- Electrification
- Station design studies
- Network integration



PROJECT MISSION

The Blue Hill Ave. Transportation Action Plan seeks to improve quality of life for corridor users in partnership with local residents to address inequities and reimagine how the corridor functions.











Slide 17

PROJECT MISSION


Transportation

Public Realm & Safety

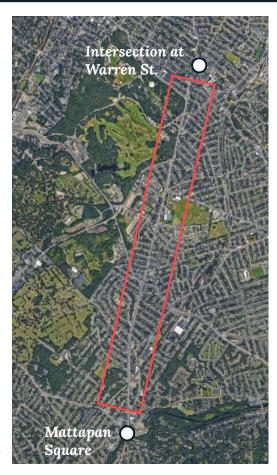
Mobility







PROJECT AREA



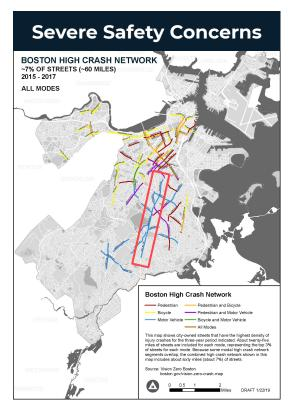
Project Extent

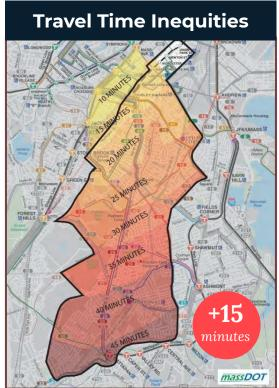
Blue Hill Avenue: South of the intersection of Warren Street and Blue Hill Ave. at Grove Hall and north of Mattapan Square


Connecting Projects

BTD is currently leading projects along Warren Street and within Mattapan Square

PROJECT MOTIVATION







BLUE HILL AVE - BY THE NUMBERS







20,000Weekday Daily Bus Riders

52%Portion of peak-period roadway users on buses

25 mins

Peak-period bus riders are experiencing delays of up to 25 minutes in either direction

Go Boston 2030 Goals:

- **Expand access**
- Improve reliability
- **Enhance safety**

Blue Hill Avenue was selected and voted as a top project in the citywide transportation plan.

VISION People's Voice I Boston Today Goals and Targets

Mattapan to LMA Rapid Bus

Faster transit connections to the medical district from southern Boston

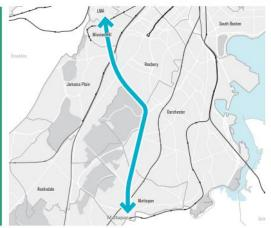
ACTION PLAN People's Voice II Boston in 2030 Projects and Policies **Project Score**

- O Access 1 • Access 2 Safety 1 O Safety 2
- Reliability Affordability Sustainability/Resiliency 1
- O Sustainability/Resiliency 2
- Governance

#19 in weighted Boston-only public voting

Project Description

boarding, and some exclusive lanes will in Roxbury, Mission Hill, and the Longwood Medical and Academic the West Station to LMA connection Boston, the LMA, and Beacon Yards.



Implementation

Approximate Cost: \$55 million for design and construction with vehicle costs to be determined Potential Funding Sources: City capital budget for design, Boston MPO TIP for roadway construction, and MassDOT/MBTA for vehicle costs Who's Responsible: RTD and PWD with MassDOT/MBTA

Time Frame: Within 5 to 15 years in conjunction with local community process

Best Practices

The Cleveland, OH, Healthline has five min frequency during rush hours, 24/7 service, off-board fare collection, dedicated ROW with higher speed limits, real time information displays, "stations" with fare machines, emergency call boxes, and elevated platforms.

Benefits and Issues Addressed

This investment will support economic opportunity along a corridor with heavy bus ridership but unreliable service, while-depending on the alignment-potentially improving other connections that head into Dudley Square and Downtown as well. Crosstown connections from this part of the city are in high demand, as shown by the ridership rates on "diagonal" routes such as the 28, yet these routes have poor reliability. Poorly served riders, plus many more residents of Dorchester and Martapan who are not near these diagonal routes today, must either drive-adding to the congested traffic on Morton Street-or ride into Downtown then back out to the LMA on the train. Replacing these lengthy, indirect, and unreliable transit commutes with a high-quality single-seat ride will benefit thousands, improve jobs access, and also attract new transit riders.



Public Input

Transit expansion is critical to the city's continued viability: Our rapid transit needs ma sections of the entire metropolitan region (e.a. Washington Street Comdor through Roxbur and continuing through Grove Hall to Mattapar assuring the continued development of Bosto by providing the critical infrastructure that can upport our growing public transportation



ENGAGEMENT TO DATE

- BTD Survey
- Livable Streets Study
- Two Public Meetings
- Civic Association &Stakeholder Meetings
- Engagement withNearby Projects



SURVEY FINDINGS





Respondents who live in ZIP codes that BHA touches directly

TRANSPORTATION



reported feeling that cars travel too fast along BHA



is a major cause of chaos + congestion

SAFETY



reported being, or knowing someone, in a crash on BHA

Morton Street

Most frequently listed unsafe intersection





want more trees and greenery along the corridor



want real-time bus arrival displays

Slide 25

LIVABLESTREETS ALLIANCE ENGAGEMENT FINDINGS



7

200

Engagement Events Community Voices

PUBLIC REALM

Most frequently desired enhancements:

- 1. Real-time Bus Arrival Info. Display
- 2. Better Street Lighting
- 3. More Street Art

"I want to see more of my neighborhood's history along Blue Hill through art."

TRANSPORTATION

Top challenges to traveling along Blue Hill Avenue:

- I. Overcrowded buses
- 2. Inconvenient weekend bus schedules
- 3. Unreliable bus service
- 4. Poor bus etiquette
- 5. Vehicle traffic/congestions
- 6. Poor road conditions

Strong desire for bike infrastructure, bus lanes, and for every bus stop along BHA to have a shelter.

All the rules and regulations mean nothing if they are not enforced.

"Nothing would improve my BHA experience more than a lower bus fare."



RELATED TO: SAFETY

43% of survey respondents reported being, or knowing someone, in a crash on BHA

Completed & On-going

- Speed Feedback Sign Installation Southbound on Blue Hill Ave. at Walk Hill
- Upgrade the BHA-American Legion Intersection
 With new signal equipment, timing changes, and accessible ramps
- Crosswalk and Bus Stop Restriping26 crosswalks, 8 bus stop boxes between Babson South up to Columbia Rd
 - Pedestrian Crossing Retiming at Intersections
 Looking specifically at Seaver, Talbot, Morton, and Columbia

Upcoming



- Safety Signage Campaign
 Throughout the corridor and neighboring communities
- Curbside Regulation Changes
 Addressing safety concerns of all modes from parking violations

56% of respondents reported feeling that cars travel too fast along Blue Hill Ave.

Completed & On-Going



Upcoming

- Speed Feedback Sign Installation Southbound on Blue Hill Ave. at Walk Hill
- Crosswalk and Bus Stop Enhancements
 Throughout the corridor and neighboring communities
- Activation of Transit Signal Priority
 At every capable major intersection along Blue Hill Ave.
- Bike BoxAt the intersection of Warren Street and Blue Hill Ave.
- Curbside Regulation Changes
 To better serve current curb uses and minimize double parking

RELATED TO: PUBLIC REALM

Completed & On-going



- New Benches Introduced to Mattapan Square and along the corridor
- Expand the City's PaintBox Program
 Hired local artists to paint city utility boxes along Blue Hill Ave
- Replace the BannersAlong the median in Mattapan Square
- Sidewalk Murals
 In front of the Grove Hall and Mattapan Libraries
- Replace Existing Trash Cans
 Along the corridor with cans that have lids and recycling containers
- Continue to expand the City's PaintBox Program
 Finish through the Fall to get all of the utility boxes painted
- Murals in publicly visible locations
 Add to the variety of visual experience and art along the corridor

Upcoming

Slide 30

PAINTBOX PROGRAM

The Boston Transportation Department worked with local artists of color this summer to paint utility boxes with unique designs along Blue Hill Ave The boxes are located throughout the corridor from Mattapan Sq to Grove Hall

BTD will continue to expand the City's PaintBox program

Finish through the Fall to get all of the utility boxes painted, working with the Arts and Culture Department to identify additional locations for other painted boxes on other major streets

















GROVE HALL MURAL - SEEKING ARTISTS

Murals in publicly visible locations

The Transportation Dept is currently looking for muralists to paint a large mural adjacent to the plaza in Grove Hall (by Flames and the municipal parking lot). For inquiries or if you are an artist, visit boston.gov/blue-hill-ave or email jacob.wessel@boston.gov

Location:



Nearby examples:







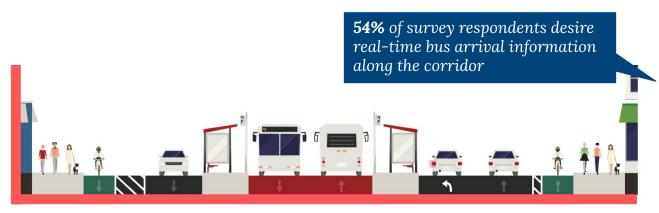
OVERVIEW



- Prioritizing public and active transportation where it is needed the most
- Providing safe, inclusive connections
- Modernizing an underserved corridor
- Committed to designing for multimodalism and based on community concerns

Slide 36

VISION: BUS



Reliable, Efficient Service

- Off-board Fare Collection
- Real-time Bus Info. Display
- Shelter Protection
- Bus Signal Priority
- Maximum Bus Travel Time
 Savings from Center-Running



25 minutes

Rush hour bus travel time between Mattapan Station and Nubian Square



422
parking spots

Amount of parking maintain between Babson in the south and Warren in the north



SELFenforcing

Due to the location of the bus lanes away from the parking lane, this concept is less plagued by double-parking and is largely self-enforcing.

VISION: BICYCLE



- Consistent, Protected BicycleConnection
- Bicycle Signal Priority
- Physically separated from Car Travel& Parking
- Easily Legible with Clear Signage and Green Lane Markings

Slide 38

VISION: TREES







VISION: PUBLIC SPACE



- BHA doubles as a critical traffic corridor and a public art gallery
- Public realm serves all and represents the community's identity
- Urban tree canopy is maintained and expanded to elevate local air quality and improve experiential quality along the roadway

Main Drivers: Safety, Accessibility, Artistic Representation, Green Space

VISION: PARKING



is a major cause of chaos and congestion

- Approximately 2 out of 3 parking spots are maintained on Blue Hill Ave in this draft plan
- Existing curb-uses will be examined to reallocate spaces to residents, businesses and customers where it is needed most
- Parking regulations to include resident spaces, commercial loading and pick-up/drop-off to reduce double parking instances and other violations

ROLL PLAN SEGMENTS

- Babson St South to Evelyn St
- Evelyn St to Donald Rd
- Donald Rd to Charlotte St
- Charlotte St to Warren St





DESIGN PROCESS



- Initial Design Phase
 Progressing from concept to initial design
- Integrate Community Voices
 Your feedback informing design considerations
- Advance to Final Design by Early 2021

 A community-centered design process supported by robust interagency review to create a finished product

FUNDING



City Capital Funding

We have dedicated funding for this effort and will prioritize this project in budget processes moving forward

- MBTA Coordination
 Prioritizing funding towards this project
- Other Funding Sources
 We will be exploring funding options from other sources such as the federal government
- Pushing Forward
 Advancing this project to be shovel-ready for rapid implementation once funds are allocated

HOW CAN I GET INVOLVED?



- Post-Meeting Survey
 Share more detailed comments and spread the survey through your community!
- Office Hours
 Come chat 1-on-1 with the Transit Team in-person and virtually, starting next week!
- Other Methods?
 If you have suggestions on other ways to involve your community, leave your thoughts in the post-meeting survey!

OFFICE HOURS - COME CHAT WITH US!

Here are other opportunities to engage with the Transit Team on Blue Hill Ave



In-Perso	n
----------	---

Virtual

Thursday, October 1 Date: 12:00 PM - 2:00 PM

Time:

Place:

Place:

Grove Hall Library Branch,

Time:

Date:

Place:

Tuesday, October 6 12:00 PM - 2:00 PM

Zoom

Date: Wednesday, October 7

Time: 4:00 PM - 6:00 PM

> Mattapan Municipal Lot #14 Corner of Cummings Highway

and Fairway St

Time:

Date:

Place:

Tuesday, October 6 5:00 PM - 7:00 PM Zoom

Registration information for these events can be found on the project page: **boston.gov/blue-hill-avenue**



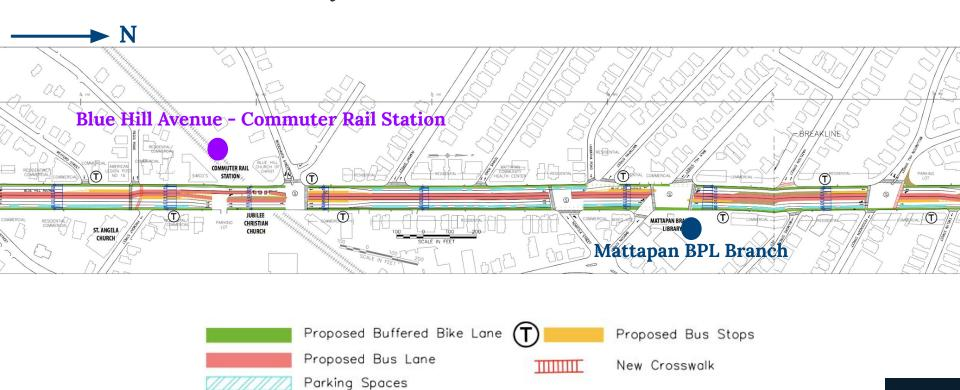
QUESTIONS & DISCUSSION



CONCEPT ROLL PLAN

Babson St South to Evelyn St

Median



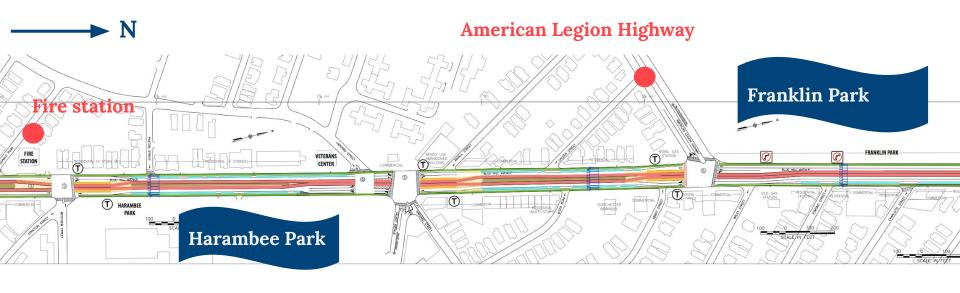


2 CONCEPT ROLL PLAN Evelyn St to Donald Rd





3 CONCEPT ROLL PLAN Donald Rd to Charlotte St





CONCEPT ROLL PLAN

Charlotte St to Warren St



