

Overview

Process Update

- Pause for reflection
- Better Coordination
- Engage youth

Action Plan Recap

- Why change Blue Hill Ave?
- Safety, Mobility, Public Realm
- Short Term Actions
- Longer Term Vision and Action Plan

Opportunity: REACH Grant

- Funding Opportunity
- Basic Elements
- Timetable
- Community input

PROCESS UPDATE: RELATED CITY of BOSTON PROJECTS



Planning and Development Agency



Neighborhood Development



Parks and Recreation



Public Works



Transportation

- BPDA PLAN: Mattapan
 Community-lead plan for Mattapan's future growth
- **DND Blue Hill Ave Action Plan**Spark economic development, business growth opportunities, and foster the entrepreneurial spirit in the community
- Boston Parks Franklin Park Masterplan
 Crafting a vision for the upcoming \$28 million investment
- Cummins Highway
 Reconstruction to improve safety and access for all transportation modes
- Warren Street
 Working to reach transit priority goals to combat delays and create safer access
- American Legion Highway Creating slower, safer streets

Blue Hill Avenue Transportation Vision and Action Plan



Project Extent Blue Hill Avenue: War

Blue Hill Avenue: Warren Street at Grove Hall to Mattapan Square

Connecting Projects

BTD is currently leading projects
along Warren Street and Cummins
Highway

BPDA is leading a planning effort with community groups, DCR, MAPC and Milton focused on greenway connections

WHY CHANGE? BLUE HILL AVE - BY THE NUMBERS







20,000Weekday Daily Bus Riders

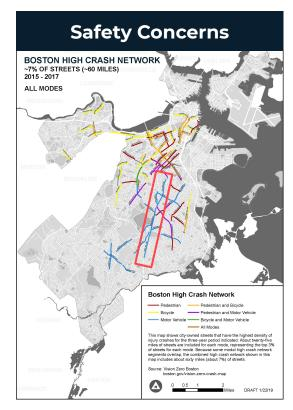
52%

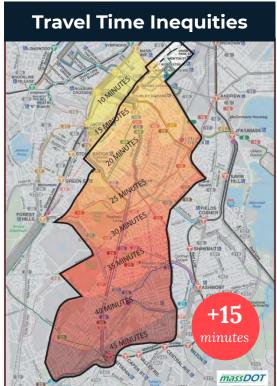
Portion of peak-period roadway users on buses

25 mins

Peak-period bus riders are experiencing delays of up to 25 minutes in either direction

WHY CHANGE?









BTD SURVEY FINDINGS





Respondents who live in ZIP codes that BHA touches directly





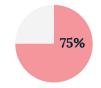
reported feeling that **drivers travel too fast along BHA**

SAFETY



reported being, or knowing someone, in a **crash** on BHA

PUBLIC REALM



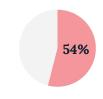
want **more trees and greenery** along the corridor

Double Parking

is a major cause of chaos + congestion

Morton Street

Most frequently listed unsafe intersection



want real-time bus arrival displays

LIVABLESTREETS ALLIANCE ENGAGEMENT FINDINGS



7

200

Engagement Events Community Voices

PUBLIC REALM

Most frequently desired enhancements:

- 1. Real-time Bus Arrival Info. Display
- Better Street Lighting
- 3. More Street Art

"I want to see more of my neighborhood's history along Blue Hill through art."

MOBILITY

Top challenges to traveling along Blue Hill Avenue:

- 1. Overcrowded buses
- 2. Inconvenient weekend bus schedules
- 3. Unreliable bus service
- 4. Poor bus etiquette
- 5. Vehicle traffic/congestions
- 6. Poor road conditions

Strong desire for bike infrastructure, bus lanes, and for every bus stop along BHA to have a shelter.

"Nothing would improve my BHA experience more than a lower bus fare."

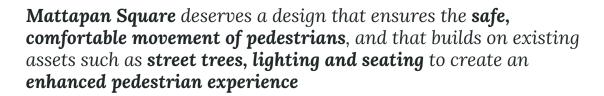
MATTAPAN SQUARE - sidewalk comfort and accessibility

EXISTING CONDITIONS











MATTAPAN SQUARE - access and identity





Mattapan Square should feel safe and comfortable for people of all ages and abilities to walk, ride a bike, and take transit. It's design should reflect the arts, culture and history of the place and the people who live, work, go to school, gather, and enjoy being part of the Mattapan community.

Blue Hill Avenue Transportation Action Plan

The Blue Hill Ave. Transportation Action Plan seeks to improve quality of life for corridor users in partnership with local residents to address inequities and reimagine how the corridor functions











SHORT TERM ACTIONS: SAFETY, MOBILITY

Completed & On-Going



Speed Feedback Sign Installation Southbound on Blue Hill Ave. at Walk Hill

Crosswalk and Bus Stop Enhancements Throughout the corridor and neighboring communities

- Improved signal timing bus, pedestrian priority At major signals along Blue Hill Ave.
- Bike Box
 At the intersection of Warren Street and Blue Hill Ave.
- Curbside Regulation Changes
 To better serve current curb uses and minimize double parking


56% of respondents reported feeling that drivers travel too fast along Blue Hill Ave


SHORT TERM ACTIONS: PUBLIC REALM

Completed & On-going



- New Benches Introduced to Mattapan Square and along the corridor
- Expand the City's PaintBox Program
 Hired local artists to paint city utility boxes along Blue Hill Ave
- Replace the BannersAlong the median in Mattapan Square
- Murals in publicly visible locations
 Add to the variety of visual experience and art along the corridor
- Sidewalk Murals
 In front of the Grove Hall and Mattapan Libraries
- Replace Existing Trash Cans
 Along the corridor with cans that have lids and recycling containers
- Continue to expand the City's PaintBox Program





Murals in publicly visible locations

BPDA's PLAN: Mattapan Public Art Project has sponsored murals at the Mattapan Teen Center and at the William E. Carter Post. Other public art is being planned in coordination with BTD and the Office of Arts and Culture.

Mattapan Teen Center, by local teen artists



In the pipeline:

- Mural by artist Jeremy
 Harrison at the William
 E. Carter Post
- Mural in Grove Hall

Future Grove Hall mural site





LONGER TERM VISION GOALS



- Prioritize public and active transportation
- Provide safe, inclusive connections
- Rejuvenate the corridor
- Serve the needs and centers people who live, work and gather here now

LONGER TERM VISION: BICYCLING



- Consistent, protected bicycle connections
- Physically separated from motor vehicles & parking
- Easily legible with clear signage and green lane markings where needed
- Bicycle signals where needed
- More greenways and better connections to them

LONGER TERM VISION: TREES



3 out of 4 survey respondents want a greener BHA.

Additional planting will be explored at remaining medians and sidewalk locations







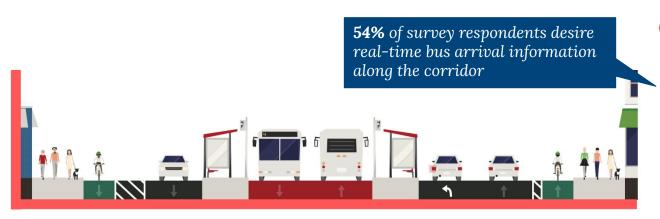
LONGER TERM VISION: PUBLIC REALM



- BHA doubles as a critical traffic corridor and a public art gallery
- Public realm serves all and represents the community's identity
- Urban tree canopy is maintained and expanded to elevate local air quality and improve experiential quality along the roadway

Safety, Accessibility, Artistic Representation, Green Space

LONGER TERM VISION: CENTER RUNNING BUS LANES



Reliable, Efficient Service

- Off-board Fare Collection
- Real-time Bus Info. Display
- Shelter Protection
- Bus Signal Priority
- Maximum Bus Travel Time
 Savings from Center-Running



25 minutes

Rush hour bus travel time between Mattapan Station and Nubian Square



Amount of parking maintain between Babson in the south and Warren

in the north

parking spots



SELFenforcing

Due to the location of the bus lanes away from the parking lane, this concept is less plagued by double-parking and is largely self-enforcing.

LONGER TERM VISION: CENTER RUNNING BUS LANES

Example: Bus Priority and pedestrian safety improvements on Columbus Ave (in construction)

Before: Shared lanes encourage speeding during off-peak hours and delay buses during peak hours

Before: Bus riders wait on narrow sidewalk with no place to sit







FUNDING OPPORTUNITY: RAISE GRANT



- FEDERAL RAISE GRANT: Up to \$25 million Center running bus lanes would be competitive The City would apply, with input from MBTA APPLICATION DUE IN JULY
- City Capital Funding
 We have dedicated funding for this effort and will prioritize this project in budget processes moving forward
- MBTA Coordination
 Prioritizing funding towards this project



QUESTIONS & DISCUSSION

