## MATTAHUNT WOODS URBAN WILD RESTORATION PROJECT

Community Open House #2 September 13, 2023

#### **ZOOM TIPS - INTERPRETATION**

Spanish and Haitian Creole interpretation is available for this meeting. Please select your preferred language option at the bottom of the screen by clicking on the globe symbol. Click "Mute Original Audio to silence other languages."

#### NOTE: EVERYONE MUST SELECT A LANGUAGE. REMEMBER TO SPEAK SLOWLY!

Se dispone de interpretación en español y criollo haitiano para esta reunión. Seleccione la opción de idioma de preferencia en la parte inferior de la pantalla haciendo clic en el símbolo del globo terráqueo. Haga clic en "Silenciar audio original para silenciar otros idiomas".

#### NOTA: TODOS DEBEN SELECCIONAR UN IDIOMA. ¡RECUERDE HABLAR LENTAMENTE!

Entèpretasyon va disponib pou lang panyòl ak kreyòl ayisyen nan reyinyon sa a. Tanpri chwazi opsyon lang prefere w pa anba ekran an pandan w ap klike sou senbòl (an ron) glòb la. Klike sou "Mute Original Audio" (Fèmen odyo lang orijinal yo) pou w pa tande lòt lang yo."

SONJE: TOUT MOUN DWE CHWAZI YON LANG. SONJE POU PALE TOU DOUSMAN!



### **ZOOM TIPS - MEETING PARTICIPATION**

Here are some tips on using Zoom for first-time users. Your controls are at the bottom of the screen:



#### Participants will be muted during the presentation.

The host will unmute you during the discussion if you raise your hand and it is your turn to talk.



#### Click the video button to turn your video on/off.

If you experience connectivity or bandwidth issues, turning off your video can help.



Use the chat to type a comment or ask a question at any time. Members of the Project Team will moderate the chat.



To raise your hand, click on "Reactions" at the bottom of your screen, and then choose "Raise Hand." Use \*9 to raise your hand via phone.

#### **ZOOM TIPS - MEETING RECORDING**

At the request of community members, this event will be recorded and posted on the project webpage for those who are unable to attend the Zoom event live:

boston.gov/improvements-mattahunt-woods

If you do not wish to be recorded during the meeting, please turn off your microphone and camera.

If your camera and microphone are off, you can still participate through the text chat feature.







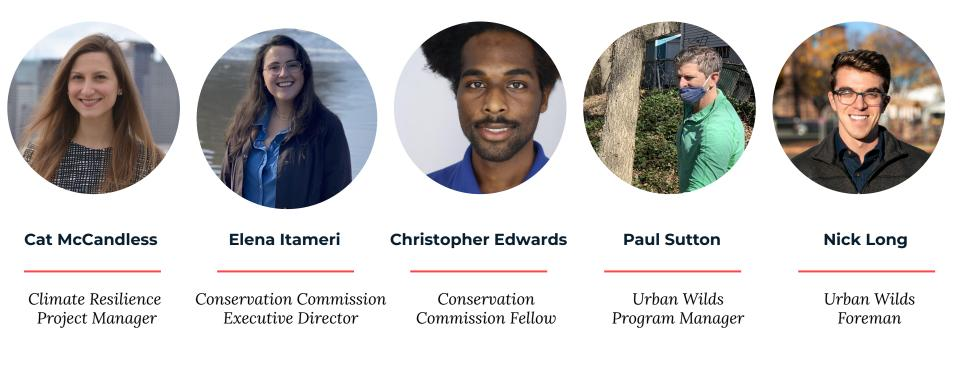
#### **MEETING AGENDA**

- Introductions
- Project Background and Timeline
- Community Engagement Summary
- Announcements
- Updated Project Design
- Discussion and Feedback
- Next Steps



# INTRODUCTIONS

#### **PROJECT TEAM - CITY STAFF**









#### **PROJECT TEAM - CROWLEY COTTRELL LANDSCAPE ARCHITECTURE**



### CROWLEY COTTRELL

Landscape Architecture

C

### COORDINATION WITH OTHER CITY OF BOSTON DEPARTMENTS



Neighborhood Services







Planning and Development Agency



Boston Centers for Youth and Families



Water and Sewer Comission



Housing



Age Strong



**b** Disabilities Commission

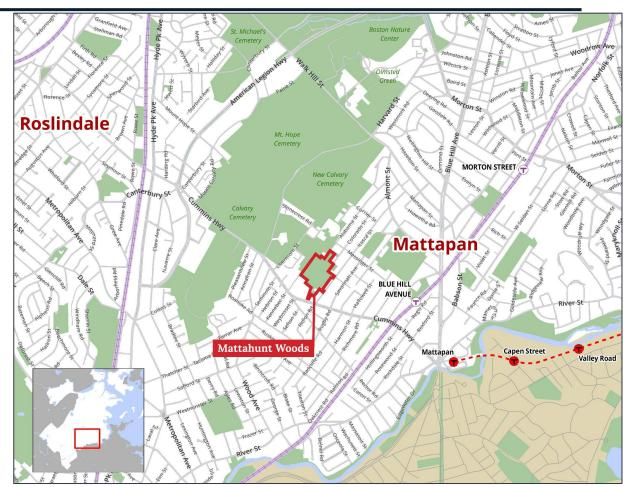
## PROJECT BACKGROUND AND TIMELINE

#### MATTAHUNT WOODS URBAN WILD

The Mattahunt Woods Urban Wild was permanently protected in 2008 through a citizen petition.


Mattahunt Woods is comprised of 8 ¼ acres of secluded forested wetlands in Mattapan.

Today, portions of Mattahunt Woods contain construction debris, automobile parts, and invasive plants, but there are still healthy plant communities and wetlands.



#### **PROJECT GOALS**

- Remove hazardous trees and invasive species
- Preserve and enhance on-site wetlands
- Create a trail system throughout the property
- Improve site access and wayfinding/signage
- Enhance the connection of the property to the nearby Mattahunt Elementary School



#### **PROJECT TIMELINE**



## COMMUNITY ENGAGEMENT SUMMARY

#### **COMMUNITY ENGAGEMENT EVENTS**

- Community Open House #1 Tuesday, May 2
- Virtual Office Hours Wednesday, May 10
- Community Site Walk Saturday, May 20
- Mayor Wu's Mattapan Coffee Hour Thursday, June 8



Project Team and residents during the May 20th site walk



#### WHAT DID WE HEAR: ECOSYSTEM IMPROVEMENTS

Remove invasive species so the property is navigable and plant native vegetation to support ecosystem health



#### WHAT DID WE HEAR: NEW ACCESSIBLE TRAILS

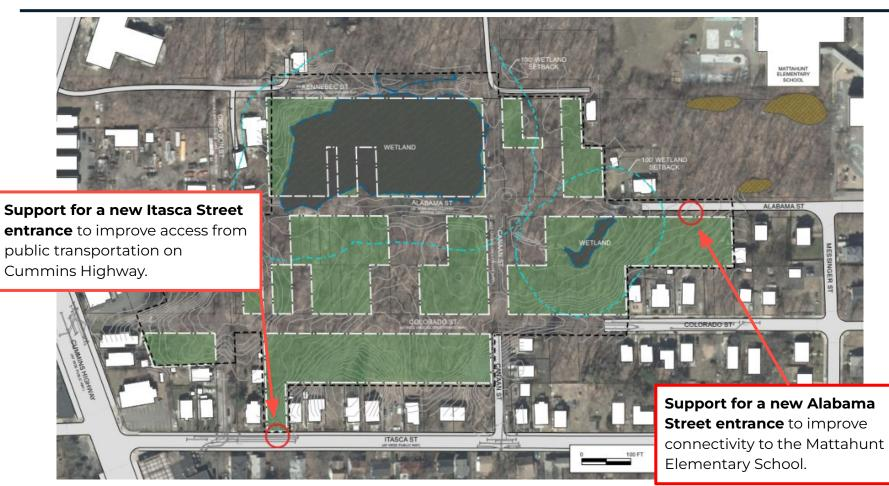
Build a new trail network consisting of boardwalks and pathways that meet Forest Service Accessibility standards



Gravel pathway in Allendale Woods Urban Wild

A wheelchair user explores the All Persons Trail at the Habitat Education Center in Belmont, MA (Credit: MassAudubon)

#### WHAT DID WE HEAR: NEW ENTRANCES



#### WHAT DID WE HEAR: ENTRANCE IMPROVEMENTS



Add benches at entrances and use bench materials that are durable (i.e. not wood) **but natural** (i.e. not metal); suggested using felled trees and benches with handles for persons with disabilities



Add bike racks at the Itasca Street entrance and Canaan Street West entrance to connect to PLAN: Mattapan's GreenLinks network



Evaluate existing lighting around the woods and explore opportunities for solar-powered lights at certain entrances.

#### WHAT DID WE HEAR: WAYFINDING AND EDUCATIONAL SIGNAGE

**Include wayfinding and educational signage**, such as site use rules, a trail map, a brief historical summary about the property, and information about wetlands and certain fauna and flora; use QR codes to access Spanish and Haitian Creole translations and more detailed information, and design signage for people of all ages and abilities

#### WELCOME TO THE ROSLINDALE WETLANDS URBAN WILD • City of Boston Urban Wilds Program

This natural area is an "Urban Wild," a place which provides habitat for native plants and wildlife, offers opportunities for hiking and nature observation, and helps reduce the negative impacts of climate change.

The City of Boston manages Urban Wilds for conservation and passive recreation. Please be a responsible steward of the Urban Wild by observing the following:

Uthan Wilds are open to the public from dawn to dusk. No trespassing after hours.
Keep your dog leashed at all times. Clean up and remove all pet waste.
Respect other visitors and support the quality of their experience.
Take all your trash out with you.
Leave rocks, plants, and other natural objects as you find them.
Observe wildlife from a distance. Do not follow or approach them.
Stay on the trail. Walking off-trail destroys vegetation and leads to erosion.



Example site rules sign at Roslindale Wetlands Urban Wild



Example trail map at Sherrin Woods Urban Wild

Example wetlands education sign in Medfield, MA

## ANNOUNCEMENTS

#### PARCEL ACQUISITION AND TRANSFER



The Boston Conservation Commission is expected to vote at the September 20th hearing to accept the transfer of 6 parcels, consisting of 20,000 SF from the Mayor's Office of Housing to be preserved as part of Mattahunt Woods

#### SIGNAGE DESIGN PARTNERSHIP WITH BOSTON NATURE CENTER







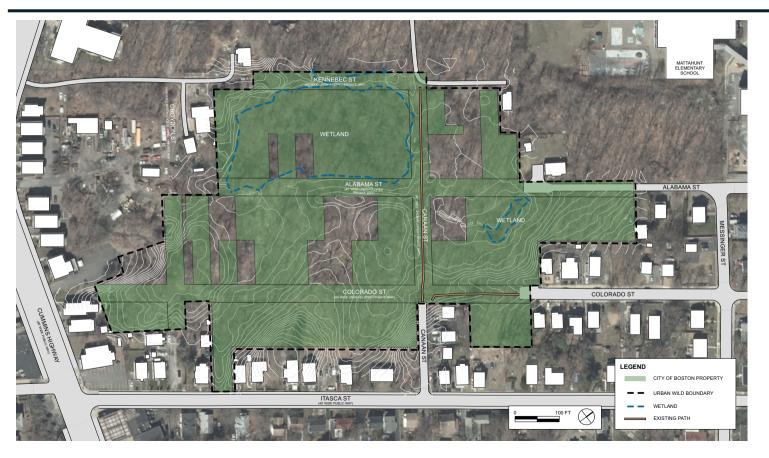






## UPDATED PROJECT DESIGN

#### MATTAHUNT WOODS URBAN WILD



#### HOW DO YOU BUILD AN URBAN WILD?



1) Trail Design

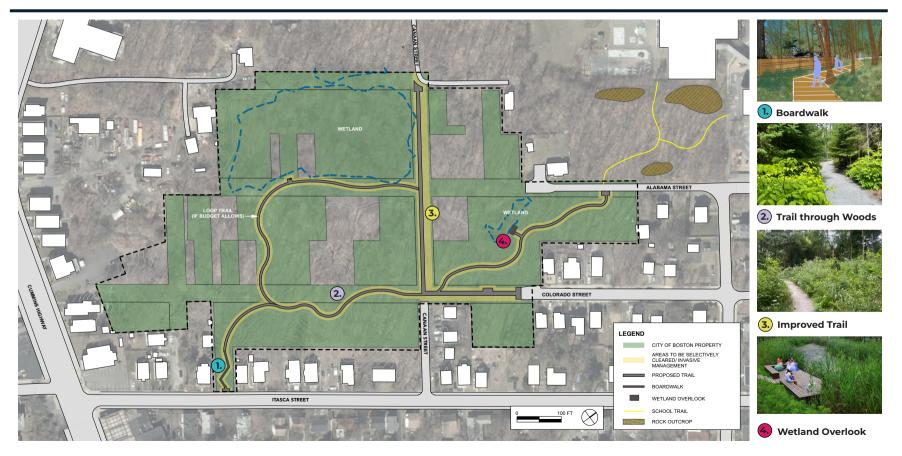


2) Layout Trails In the Field

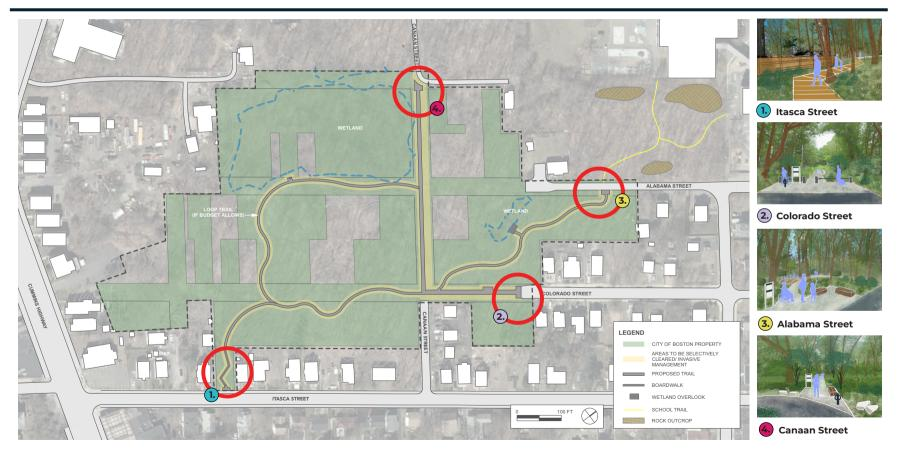


3) Adapt to Site Conditions

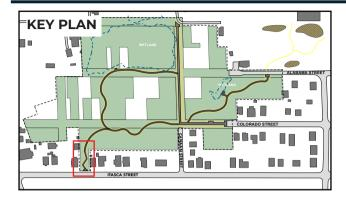
#### **PROPOSED TRAIL DESIGN**




#### **PROPOSED ENTRANCES**



### **ITASCA STREET ENTRY (EXISTING)**







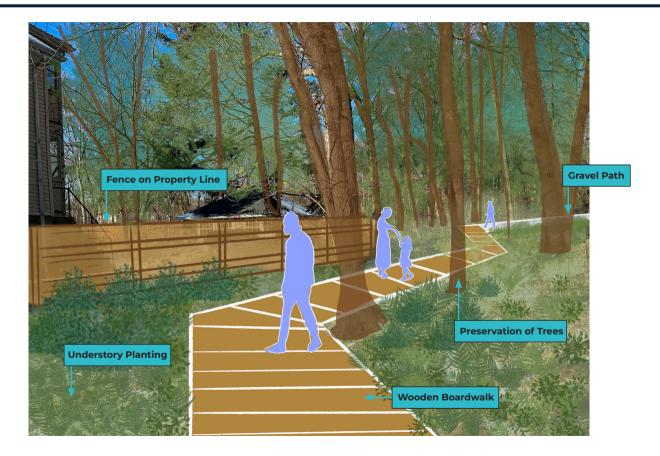
#### **ITASCA STREET ENTRY**




#### **ITASCA STREET ENTRY - EXISTING VIEW**



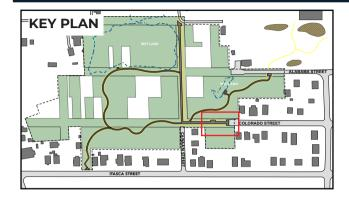
#### **ITASCA STREET ENTRY - PROPOSED VIEW**



#### **ITASCA STREET ENTRY - CHARACTER INSPIRATION**



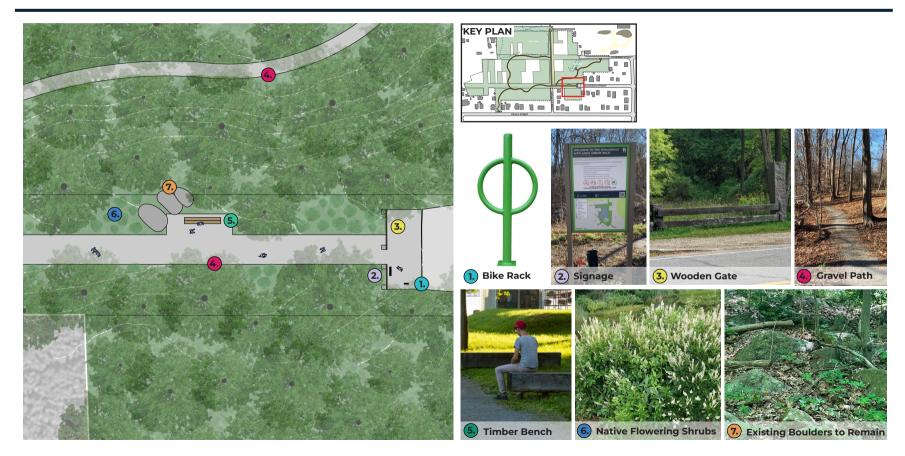
### COLORADO STREET ENTRY (EXISTING)







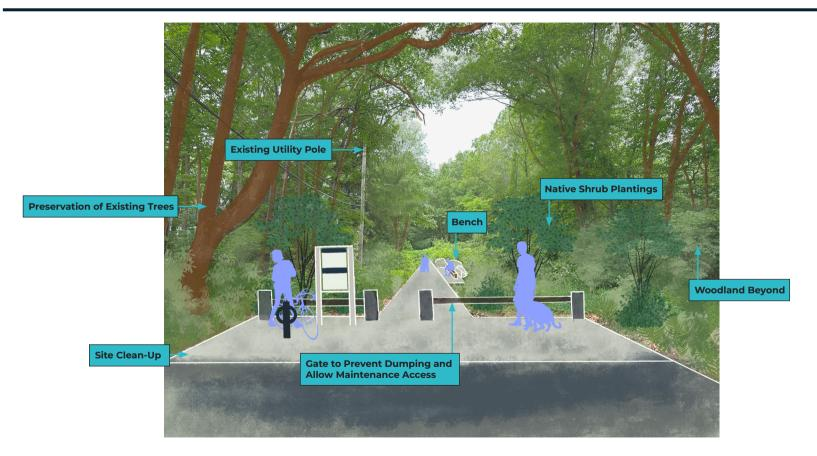
#### **COLORADO STREET ENTRY**



### **COLORADO STREET ENTRY (EXISTING)**



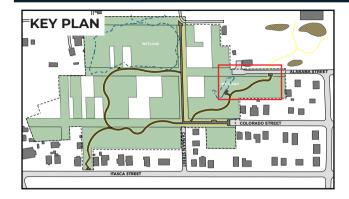
#### **COLORADO STREET ENTRY (PROPOSED)**



#### **COLORADO STREET - CHARACTER INSPIRATION**



#### ALABAMA STREET ENTRY (EXISTING)







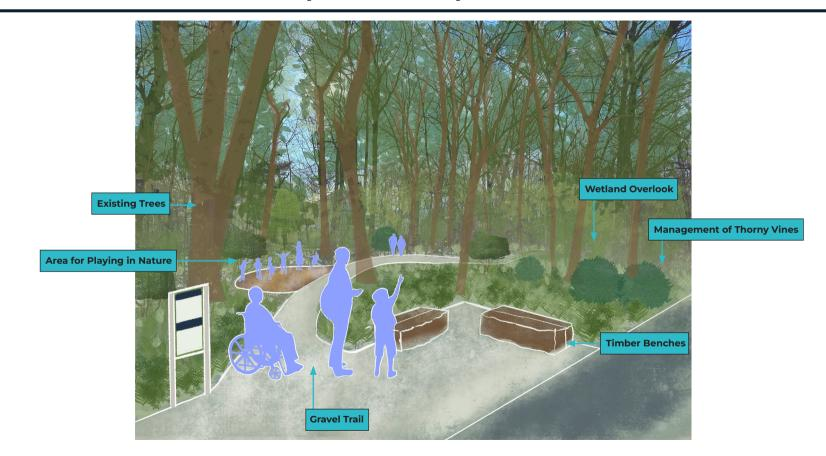
#### **ALABAMA STREET ENTRY**



#### ALABAMA STREET ENTRY (EXISTING)



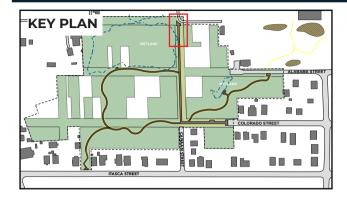
### ALABAMA STREET ENTRY (PROPOSED)



#### **ALABAMA STREET ENTRY - CHARACTER INSPIRATION**



## CANAAN STREET WEST ENTRY (EXISTING)

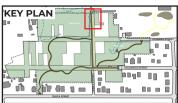






#### **CANAAN STREET WEST ENTRY**







**Bike Rack** 



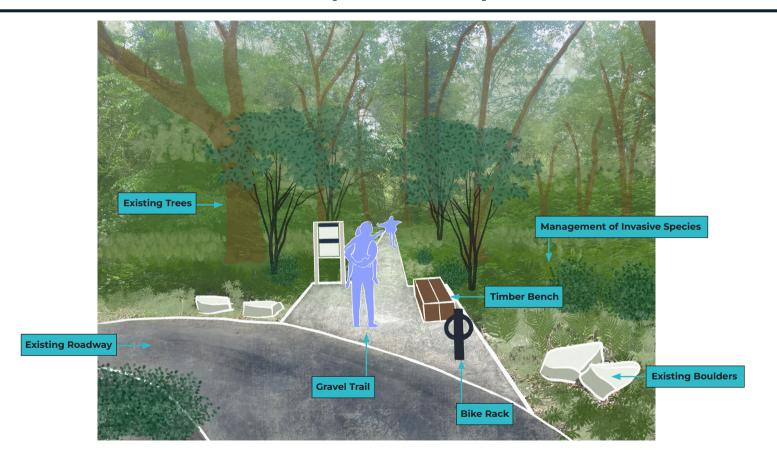




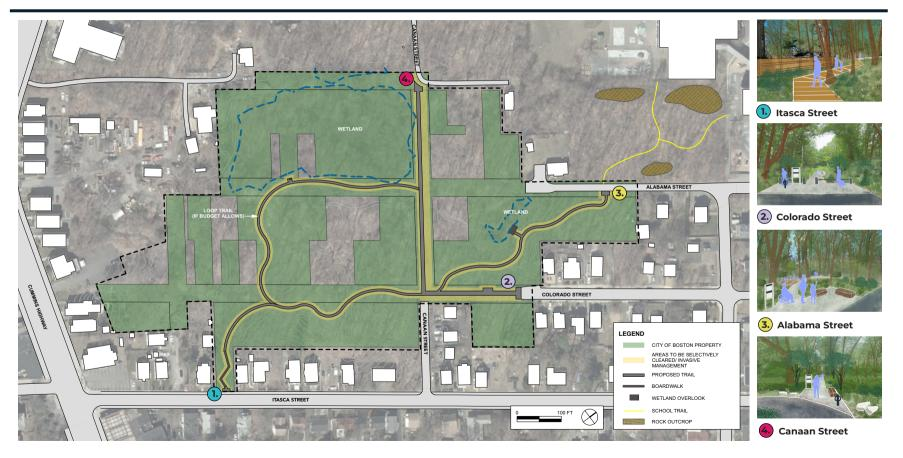
#### **CANAAN STREET WEST ENTRY (EXISTING)**



#### **CANAAN STREET WEST ENTRY (PROPOSED)**



#### **PROPOSED TRAIL DESIGN**



# WE WANT TO HEAR FROM YOU!

#### **DISCUSSION PROMPTS**

- What did you like about the design for the entrances and trail system? What didn't you like?
- Do you have additional input that was not captured in the final design?
- What other questions do you have for the project team?

**Wednesday, September 20** Boston Conservation Commission expected to vote to accept parcel transfer from the Mayor's Office of Housing Winter 2023 - Fall 2024 Construction bidding and construction period

**Fall 2023** Project Team will finalize design and begin permitting with the Conservation Commission. **Stay tuned for updates!** 

#### Spring-Summer 2024

Signage design process with Boston Nature Center

#### **MORE INFORMATION:**

Visit **boston.gov/improvements-mattahunt-woods** to find project information. A recording of this meeting will be posted in the coming days, along with translated versions of this presentation.

Visit **boston.gov/departments/environment#newsletter** to sign up to receive updates.

Contact Catherine at catherine.mccandless2@boston.gov if you have any additional questions or comments!

# THANK YOU!